

Ovoot Coal Resources and Reserves Updated – Revised

Aspire Mining Limited (ASX: **AKM**) (Aspire or the Company) refers to its ASX announcement titled 'Ovoot Coal Resources and Reserves Updated' released on the 14th November 2024. To ensure transparency and compliance with the ASX Listing Rules, the Company is providing additional information and clarifications.

Attached is the revised announcement. The changes made are outlined as below:

- A section under a new heading 'Geological context and regional interpretation' has been included on Page 4.
- A section under a new heading 'Drill hole collars' has been included on Page 8.
- A section under a new heading 'Sampling, sub-sampling and assaying techniques' has been included on Page 10.
- Figure 5 has been added under the heading 'Structural and coal quality modelling'.
- The heading 'Comparison with prior estimates' on Page 13 has been modified to 'Comparison with prior Coal Resource estimate', and further details have been included.
- Further detail has been provided under the heading 'Coal Reserve model preparation' on page 16.
- Further detail has been provided under the heading 'Pit optimisation' on page 16.
- Further detail including Figures 7 through 10 showing Life-of-Mine pit and dump design have been provided under the heading 'Pit and Dump Design' on page 17.
- Further detail has been provided under the heading 'Mine Scheduling' on page 19.
- Further detail has been provided under the heading 'Capital and Operating Cost Forecast' on page 21.
- A section under a new heading 'Funding Assumptions' has been included on page 22.
- Further detail under the heading 'Revenue Forecast and Economic Cut-off' has been included on page 23.
- A section under a new heading 'Sensitivity Analyses' has been included on page 23.
- A section under a new heading 'Comparison with prior Coal Reserve estimate' has been included on Page 24.
- Updates to the JORC Table 1 'Checklist of Assessment and Reporting Criteria (The JORC Code, 2012 Edition') have been made in the following areas:
 - Section 2, Drillhole information; and
 - o Section 4: Cut-off parameters.
- Appendix A has been added with detail of historical drillholes used in preparation of the updated Coal Resource model.
- Inserted a heading 'Disclaimer' within the text beneath the heading 'Forward Looking Statements' on page 53.
- Included a new section under heading 'Non-IFRS and Other Financial Measures' on page 53.

All other details in the previous announcement remained unchanged.

– Ends –

This announcement was authorised for release to the ASX by the Board of Directors.

Aspire Limited ABN: 46 122 417 243 T +61 7 3303 0827 E info@aspirelimited.com



For Enquiries:

Sam Bowles | Chief Executive Officer info@aspirelimited.com

Dannika Warburton | Investor & Media Relations: ir@aspirelimited.com

Phone:

+61 7 3303 0827 (Brisbane Office) +97 6 7011 6828 (Mongolia Office) +61 2 8072 1400 (Share Registry)

Follow Aspire Limited:

Email Alerts https://aspirelimited.com/contact/email-alerts/

LinkedIn

https://www.linkedin.com/company/aspire-limited/



About Aspire Limited

Aspire Limited (ASX: AKM) is developing premium coking coal deposits in an environmentally sensitive manner to support global sustainable development, deliver shared prosperity to local host communities and long term value and growth for our shareholders.

Aspire's assets include the Ovoot Coking Coal Project (100% owned) and Nuurstei Coking Coal Project (90% owned) – both assets are strategically located in Khuvsgul aimag (province) of north-western Mongolia which are proximal to end markets.

The Ovoot Coking Coal Project (Ovoot) is world-class in terms of scale, product quality and project economics. With all major approvals in place, Aspire is now on a pathway to production with the view to deliver a highly sought-after 'fat' coking coal, classified within the highest category of coking coals, to customers in China and other end markets where there is robust forecast demand.

Aspire's transformational projects make the company uniquely positioned to deliver value and build a sustainable future in Mongolia. Aspire is deeply committed to responsible and sustainable development, prioritising community well-being and environmental protection. Aspire's operations include the construction of a new public-use highway and the creation of significant employment opportunities.

The Company is led by a proven team with extensive Mongolian mining and logistics experience and benefits from strategic alliances with key stakeholders as well as substantial support from Mongolian investors.

For further information, please visit: <u>aspirelimited.com</u>



Forward-Looking Statements

This report may contain forward-looking information which is based on the assumptions, estimates, analysis, and opinions of management and engaged consultants made in light of experience and perception of trends, current conditions and expected developments, as well as other factors believed to be relevant and reasonable in the circumstances at the date that such statements are made, but which may prove to be incorrect.

Assumptions have been made by the Company regarding, among other things: the price of coking coal, the timely receipt of required governmental approvals, the accuracy of capital and operating cost estimates, the completion of a feasibility studies on its exploration and development activities, the ability of the Company to operate in a safe, efficient and effective manner and the ability of the Company to obtain financing as and when required and on reasonable terms. Readers are cautioned that the foregoing list is not exhaustive of all factors and assumptions which may have been used by the Company.

Although management believes that the assumptions made and the expectations represented by such information are reasonable, there can be no assurance that the forward-looking information will prove to be accurate.

Forward-looking information involves known and unknown risks, uncertainties, and other factors which may cause the actual results, performance, or achievements of the Company to be materially different from any anticipated future results, performance or achievements expressed or implied by such forward-looking information. Such factors include, among others, the actual market price of coking coal, the actual results of current exploration, the actual results of future exploration, changes in project parameters as plans continue to be evaluated, as well as those factors disclosed in the Company's publicly filed documents. Readers should not place undue reliance on forward-looking information.



Ovoot Coal Resources and Reserves Updated

Aspire Mining Limited (ASX: **AKM**) (**Aspire** or the **Company**) is pleased to advise that estimation of updated JORC (2012) compliant Coal Resources and Coal Reserves within mining license MV-017098 upon which the Ovoot Coking Coal Project (**OCCP**) is based has been completed by SRK Consulting MGL LLC (**SRK**).

Headlines

- Most detailed and comprehensive review of OCCP ever conducted confirms world class status and underwrites financing strategy.
- Total Coal Resource of 219.4 million tonnes (Mt) has been estimated, including 99.5 Mt Measured, 100.9 Mt Indicated, and 19.0 Mt Inferred.
- Total Coal Reserve of 130.1 Mt has been estimated on an assumed as received Run-of-Mine (ROM) moisture basis of 2.9% as received (ar), comprising 76.8 Mt Proved and 53.3 Mt Probable.
- The conservative Life-of-Mine (LOM) plan, upon which the Coal Reserve estimate was based, included for an overall mine life of 31 years following commencement of production at up 5 Mtpa ROM coal mining and processing, resulting in a low average total stripping ratio of 6.5 bank cubic metres (bcm) of overburden per 1 ROM tonne of total coal produced.
- Highlights from the underlying project cost model include low initial capital costs, with payback achievable within three years of production commencing and delivering overall NPV₁₀ of just under USD 1.6 billion.

Highlights

- The Board of Aspire acknowledge that completion of revised estimates of JORC (2012) compliant Coal Resources and Coal Reserves at the Ovoot project has taken longer than forecast to shareholders. This has been an extensive exercise to complete, with a significant amount of underlying work having been completed to support this process with significantly greater detail considered in relation to the transportation and logistics systems and supporting infrastructure necessary to deliver washed coking coal product to customers.
- Total Coal Resource of 219.4 Mt has been estimated, including 99.5 Mt Measured, 100.9 Mt Indicated, and 19.0 Mt Inferred.
 - The Coal Resource estimated within the Ovoot mining license and meets the JORC Code's *reasonable prospects of eventual economic extraction* (**RPEEE**) criterion.
 - Ply correlations in the southwest of the deposit were updated based upon detailed assessment of downhole geophysical logging and coal quality information from both historical drillholes and drilled since the prior estimate was prepared, in Q4 2022.
 - Reduction in Total Coal Resource resulting from the updated ply correlations and application of more stringent and conservative criteria is offset by a significant reduction to the modelled ash content within the Upper Seam and improvement of modelled coking properties.
- Total Coal Reserve of 130.1 Mt has been estimated on an assumed as received Run-of-Mine (ROM) moisture basis of 2.9% (ar), comprising 76.8 Mt Proved and 53.3 Mt Probable.

Aspire Limited ABN: 46 122 417 243 Level 19, 10 Eagle Street, Brisbane QLD 4000 T +61 7 3303 0827 E info@aspirelimited.com



- Based upon this, a Total Marketable Coal Reserve of 97.9 Mt has been estimated on basis of washing to produce a 9.0% ash air dried (ad) product with total moisture of 10.0% (ar), including 60.0 Mt Proved and 37.9 Mt Probable.
- Only coal from the Upper Seam was included, with the Lower Seam and coal deeper than 350m excluded assuming potential future extraction by underground mining methods. This reduces the footprint of disturbance, expedites in-pit waste dump development and consequently reduces overburden haulage distances and mining costs.
- The conservative Life-of-Mine plan, upon which the Coal Reserve estimate was based, included for:
 - Commencement of mining and processing at a rate of 1.5 million tonnes per annum (Mtpa) of ROM coal;
 - Ramp-up of production rate and modular expansion of the onsite Coal Handling and Preparation Plant (CHPP) processing capacity aligned with addressing community concerns and securing access to rail capacity;
 - Onsite processing of coal to produce a premium washed 'fat' coking coal, transporting it across public road (accessed under a toll fee arrangement) to a rail terminal planned to be constructed;
 - Transloading to rail wagons and delivering into China utilising the trans-Mongolian railway, for sale to customers in northern and northeastern China.
 - An overall mine life of 31 years following commencement of coal production, at up 5 Mtpa ROM coal mining and processing.
- Highlights from the underlying project cost model include:
 - o Low initial capital costs, with payback achievable within three years of production commencing.
 - NPV₁₀ of just under USD 1.6 billion on basis of low forecast operating costs, and coal sales prices per forecasts provided by Fenwei Digital Information Technology Co., Ltd (Fenwei).
 - Further detail will be communicated post completion of the Independent Technical Review.



Coal Resource Estimate

SRK were engaged to prepare an updated Coal Resource Estimate for the Ovoot deposit within mining license MV-017098. Work in relation to this comprised of two main phases. Firstly, onsite supervision by Competent Person was provided for a small infill exploration program conducted in Q4 2022. Secondly, information pertaining the historical exploration activities conducted at Ovoot was collated, validated and evaluated to prepare update to the previously prepared Coal Resource model and estimate, but escalated to rebuilding a completely new Coal Resource model on basis of evaluation findings.

The total Coal Resource within the Ovoot mining license is estimated to be 219.4 Mt (refer to Table 1 and Table 2). The Measured Coal Resource is estimated at 99.5 Mt, Indicated Coal Resource is estimated at 100.9 Mt and the Inferred Coal Resource is estimated at 19.0 Mt. The total tonnage of coal above 350 m depth (suited to open pit mining) is estimated at 201.2 Mt. The total tonnage of coal at and below 350 m depth is estimated at 18.2 Mt.

Coal Resource Category	Coal Area (Th.m²)	RD (ad) (t/m ³)	In-situ RD (t/m ³⁾	Coal Resource (Mt)	Moisture (ad) (%)	Ash (ad) (%)	VM (ad) (%)	FC (ad) (%)	TS (ad) (%)	GCV (ad) (kcal/kg)	CSN (#)	P (%)
Measured	17,902	1.45	1.43	99.5	0.5	18.4	26.8	54.0	1.2	6,734	8	0.27
Indicated	28,609	1.45	1.42	100.9	0.5	21.3	26.3	51.8	1.5	6,518	7	0.25
Inferred	2,466	1.45	1.42	15.0	0.6	20.2	25.2	52.4	1.3	6,473	7	0.15
Inferred (Weathered)	1,078	1.42	1.31	4.0	0.7	15.6	25.0	54.8	0.9	6,442	3	0.19
TOTAL	50,056			219.4								

Table 1. Summary of Coal Resources as at 31 October 2024

Table 2. Coal Resource by depth from surface as at 31 October 2024

Coal Resource Category	Depth (m)	RD (ad) (t/m ³)	In-situ RD (t/m ³⁾	Coal Resource (Mt)	Moisture (ad) (%)	Ash (ad) (%)	VM (ad) (%)	FC (ad) (%)	TS (ad) (%)	GCV (ad) (kcal/kg)	CSN (#)	P (%)
	0-100	1.39	1.36	8.8	0.5	11.3	27.1	58.8	1.3	7079	6	0.29
	100-200	1.44	1.43	55.9	0.5	16.6	27.6	55.2	1.3	6916	8	0.30
Measured	200-300	1.47	1.45	25.5	0.5	22.1	26.1	51.3	1.1	6432	8	0.21
	300-400	1.46	1.43	9.4	0.5	26.0	23.7	49.7	1.2	6135	7	0.25
	400-500	1.47	1.45	0.001	0.6	30.7	22.0	46.7	1.1	5579	8	0.05
Sub-total				99.5								
	0-100	1.40	1.34	5.8	0.7	16.6	26.0	55.8	1.1	6828	5	0.23
	100-200	1.43	1.41	43.1	0.5	18.1	27.9	53.4	1.3	6808	7	0.36
Indicated	200-300	1.48	1.45	36.5	0.5	24.6	26.2	48.8	1.3	6218	7	0.18
	300-400	1.45	1.43	19.2	0.4	24.1	24.1	51.3	2.3	6270	8	0.17
	400-500	1.45	1.43	6.3	0.4	22.9	22.9	50.5	2.1	6126	8	0.09
Sub-total				100.9								
	0-100	1.44	1.36	5.3	0.5	19.0	24.9	49.6	1.1	5988	5	0.14
	100-200	1.45	1.42	11.0	0.6	20.2	25.4	52.8	1.3	6550	7	0.15
Inferred	200-300	1.47	1.44	2.2	0.5	20.9	25.2	53.2	1.2	6618	8	0.11
	300-400	1.46	1.42	0.5	0.6	26.2	23.0	49.7	1.1	6027	7	0.30
	400-500			-								
Sub-total				19.0								
TOTAL				219.4								



The Coal Resource estimation for the Ovoot Project presented in this announcement has been carried out and reported under the principles and guidelines of the Australasian Code for Reporting Exploration Results, Mineral Resources and Ore Reserves (The JORC Code 2012).

The information within this announcement that relates to Exploration Results and Coal Resources is based upon information compiled by Mr Ganzorig Tuvshinbayar, a Competent Person who is a Member of The Australasian Institute of Mining and Metallurgy (Member № 324823). Mr Tuvshinbayar is a full-time employee of SRK Consulting MGL LLC.

Mr Tuvshinbayar graduated with a Bachelor's degree (BSc) in Management of Geology and Mining from the National University of Mongolia in 2008 and has been directly involved in geological research and mineral and coal exploration and mining for more than 15 years. He has sufficient experience which is relevant to the style of mineralisation and type of deposit under consideration and to the activity being undertaken to qualify as a Competent Person as defined in the 2012 Edition of The JORC Code.

Mr Tuvshinbayar consents to the inclusion in this announcement of the matters based on his information in the form and context in which it appears.

The Coal Resource estimated within the Ovoot mining license and meets the JORC Code's *reasonable prospects of eventual economic extraction* (**RPEEE**) criterion, after applying the following parameter limits:

- The minimum coal seam thickness used for reporting Coal Resources is 0.3m.
- The maximum raw ash value is $\leq 45\%$ (ad).
- Coal tonnage calculations are based on the modelled in-situ density, as derived from the Preston-Sanders (2003) equation using an assumed in-situ moisture of 2.9% (ar).
- Coal above 350m depth is amenable to open pit mining methods.
- Coal below 350m depth is considered suitable for underground mining.

Geological context and regional interpretation

Mongolia lies on part of the large accretionary collage of Precambrian to Early Palaeozoic passive and active margin terranes (Traynor and Sladen, 1994) referred to as the Central Asian Orogenic Belt (**CAOB**) (Wilhelm et al., 2008). The belt separates the Siberian Craton to the north from the Tarim/North China Blocks to the south.

Palaeozoic arcs, backarc/forearc basin assemblages, associated subduction complexes and continental slivers were progressively accreted around a central nucleus comprising Precambrian cratonic block in the Hangay region (Badarch et al., 2002). The history of accretion and amalgamation was complex, with the main stages of amalgamation occurring during the Neoproterozoic, Cambrian-Ordovician, Devonian, Pennsylvanian-Permian and Triassic (Badarch et al., 2002). During this time, the southward-growing southern margin of the Siberian Craton always faced an open ocean with a north-dipping subduction zone (Kroner et al., 2007). By the Triassic a substantial fold belt, underpinned by a variety of granitic plutons, existed across Mongolia (Traynor and Sladen, 1994).

Regional geological maps of Mongolia show that the Oyut-Zuundel Basin (**OZB**) lies in the northern part of the COAB, between the carbonate shelf rocks of the Dzhida Belt and the metamorphic rocks of the East Sayan System (refer Figure 1). The presence of carbonate rocks in the Ovoot-Zuundel area and the lack of metamorphic rocks in the immediate surrounds, indicates that basement makes up part of the Dzhida Belt. The Project is situated on the western edge of the Ovoot Jurassic-Carboniferous sedimentary basin, which in turn is part of the large Orkhon-Selenge Basin shown on Figure 1.



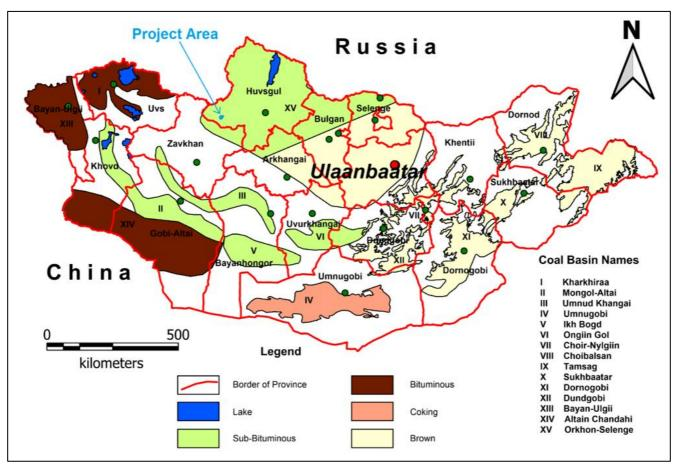


Figure 1. Mongolia coal basins with project location

The Ovoot Basin is Jurassic to Cretaceous in age and is estimated to cover some 240,000 km². The basin succession unconformably overlies basement rocks consisting of:

- Lower Cambrian metamorphosed sediments and limestones;
- Permian volcanic -subvolcanic units;
- Late Permian to Early Triassic granitoid intrusions.

The older basement fabric and composition provide a first-order control on younger overlying basin architecture and evolution. A major east-west suture (controlling the course of the Selenge River), the Bulnai Fault, lies to the south of the OZB and accommodated extensional and compressional events that took place along the marge of the Siberian craton during the final stages of amalgamation. This fault is one of a number of arcuate sutures/terranes in the central Hangay region that provided the first-order structural grain for younger basin development in Mongolia.

This crustal fabric controlled the geometry and kinematics of all subsequent tectonic events (Badarch et al., 2002), including the four main basin-forming events evident in the OZB area.



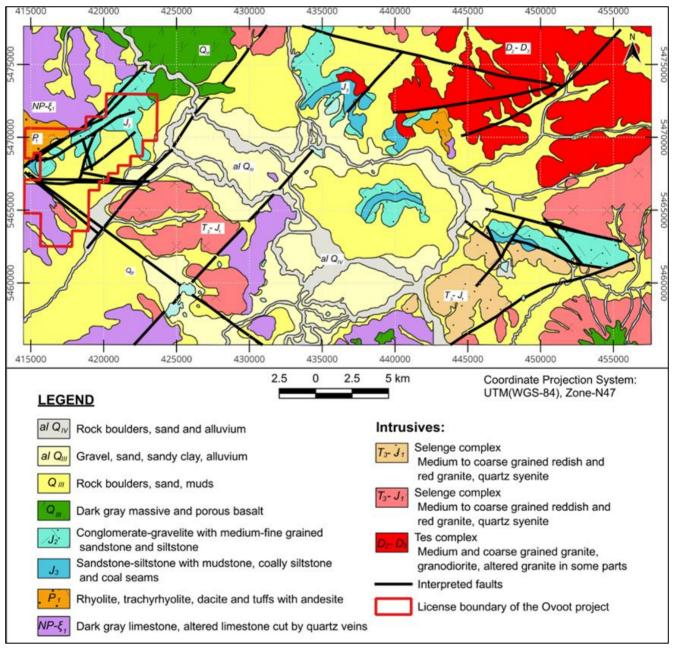


Figure 2. Local geology map

The Ovoot coal basin is a depression that is elongated in a general northeast trend. The depression has two troughs that are separated by a spur of basement high trending southeast. The southeastern limit of the depression is tectonic. The boundary of coal-bearing strata is a prominent normal fault trending to the northeast. Exploration data confirm that to the northeast the fault bifurcates into two main branches as shown in Figure 2, which also shows basement contours with an outline of coal-bearing strata extents. The total thickness of coal-bearing strata is approximately 300 – 400 m, increasing from the southwest to the northeast.

Coal occurs in two structurally and geometrically complex seam packages designated the Upper Seam (U seam code prefix) and lower Seam (LO seam code prefix). A stratigraphy column is provided in Figure 3.

Quaternary alluvium and locally basalt lavas cover most of the basin, occupying the main drainage courses and adjacent plains. The thickness of the Quaternary cover is in the range from 20 m to 150 m.



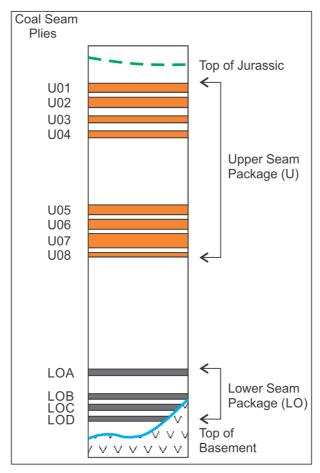


Figure 3. Ovoot coal seam sequence

Exploration work and data

Several phases of exploration works have been carried out within and surrounding the current Ovoot mining license, and in preparing the Coal Resource estimate, the following exploration work and data were utilized:

- Topographic survey completed for 2,703 ha at 1:2,000 scale (in 2010) and a drone topographic survey and mapping of the entire 5,144 ha mining license was undertaken at 1:1,000 scale (in 2019).
- Geophysical surveys, including:
 - Seven dipole-dipole induced polarisation sections at 1:5,000 scale, covering 17.9 line-kilometres;
 - Airborne magnetic survey at 1:25,000 scale, covering 11,364 line-kilometres with lines spaced at 50 500 m;
 - Ground-based gravimetric survey, covering 1,702 measurement points with a grid 100m by 200m covering the license area; and
 - Seismic survey, incorporating twelve two-dimensional seismic lines for a total length of 53 km.
- 220 boreholes for a total of 46,220.55 drilled metres.
- Hydrogeological study across 18 wells.
- Geotechnical study across 10 holes.
- Coal sampling across 9,145 core samples.
- All coal samples were analysed for Total Moisture, Inherent Moisture, Ash, Volatile Matter (VM), Fixed Carbon (FC), Gross Calorific Value (GCV), Total Sulphur (TS), Relative Density (RD), Hardgrove Grindability Index (HGI), Crucible Swelling Number (CSN), G Caking Index (G), Ultimate, Major Element Chemistry Phosphorus (P) and Chlorine, inductively coupled plasma-mass spectrometry (ME-MS81h).



Drilling and data collection

Subsequent to completion of the previous Coal Resource estimate¹ by Xstract Mining Consultants Pty Ltd (**Xstract**) as at 31 July 2013 (**Xtract 2013**), a drilling program in 2022 was implemented under SRK's supervision by third parties commissioned by Aspire.

A total of eleven boreholes were drilled at the Ovoot Project area and three additional boreholes at the Mogoin Gol mine area were drilled between October and November 2022. A water well (WB01b) was also drilled but not cored (twinned with existing hole WB01a). Boreholes were completed by Universal Drilling LLC using two HYDX-6A hydraulic drilling rigs. The rigs used a conventional wire-line diamond drilling technique: a dual-wall core barrel with a split inner tube to produce PQ- and HQ-sized diamond core with water circulation. Drilling fluids used were CR-650, AusGel and AusTrol. Drilling rigs were organised in two 12-hour shifts (day and night). The total drilled length was 1,957.9 m. Overall core recovery was greater than 92%. Borehole details are provided in Table 3.

Downhole geophysical logging was undertaken by Galaxy Geo Mongolia LLC, who used standard geophysical methods to measure natural gamma, dual density, resistivity, calliper, deviation on all drillholes for a total of 1,921.5 m. Down-hole acoustic televiewer (ATV)[°] surveys were acquired on four drillholes for a total of 573.0 m.

Upon completion of the drilling program in November 2022, all drillhole collar positions were surveyed with a Sokkia GSR2700IS GPS instrument with the UTM, Datum 1984 Zone 47 North system by Khuvilgaan Gazar LLC.

Aspire contracted Trigteq LLC (**Trigteq**) to conduct on-site exploration rig monitoring and core logging. Trigteq appointed two rig geologists for each drilling rig (day shift and night shift). Rig geologists were responsible for core handling, logging records (drilling daily operation report, core recovery, rock quality designation (RQD), lithology, weathering, colour, other primary features) and photographing the chip and core samples.

SRK provided technical oversight and guidance to the Trigteq geologists during the drilling program. All drillholes were logged in full, to the end of hole. All records in hardcopies were entered in an electronic database, including geological logging, core photographs and geophysical surveys.

Detail of the collars for all other drillholes used in preparation of the updated Coal Resource model, which had been used in preparation of the previous Coal Resource model, are included in Table 9 and Table 10 within *Appendix A: Historical drillholes used in updated Coal Resource estimate*.

Hole ID	Easting (m)	Northing	RL	Dr	illed Depth	n (m)	Azimuth	Dip (°)	Core
		(m)	(m)	PCD	Core	Total	(°)		Recovery (%)
DH401R2	416961.74	5467351.9	1827.911	5	153	158	0	90	81.7%
DH402	416573.84	5467311.3	1839.101	2.5	170.3	172.8	0	90	97.5%
DH403	416613.11	5466976.8	1828.884	53	60	113	0	90	95.0%
DH404	417010.33	5466967.1	1819.967	34.5	99.5	134	0	90	94.2%
DH405	416772.72	5467050	1826.532	55.6	57.7	113.3	0	90	95.8%
DH406R	416772.19	5467158.7	1829.837	62	62	124	0	90	99.0%
DH407	417026.7	5467119.7	1822.59	79	83.5	162.5	0	90	91.5%
DH408	417202.27	5467254.9	1818.882	90.6	69.6	160.2	0	90	95.0%
DH409	415698.1	5467078.1	1852.518	69	26.1	95.1	0	90	99.0%
DH409R	415695.63	5467084.4	1852.873	49	21	70	0	90	99.0%
DH412	415858.17	5467257	1862.832	76.4	73.6	150	0	90	99.6%
DH413	415590.95	5466839.8	1843.467	53.5	101.5	155	0	90	85.7%
MG221	415139.03	5467331.2	1856.151	70	0	70	0	90	NA
MG222	415062.12	5467234.4	1855.556	70	0	70	0	90	NA
MG223	415228.92	5467220	1853.283	67.3	26.7	94	0	90	91.3%
WB01b	423060.09	5470643.4	1780.597	116	0	116	0	90	NA
DH401R2	416961.74	5467351.9	1827.911	5	153	158	0	90	81.7%
DH402	416573.84	5467311.3	1839.101	2.5	170.3	172.8	0	90	97.5%
DH403	416613.11	5466976.8	1828.884	53	60	113	0	90	95.0%
Total (m)				953.4	1,004.5	1,957.9			
Subtotal of	PQ core (m)				131.6				
Subtotal of	HQ core (m)				872.9				

Table 3. Drillholes completed under Aspire management and SRK supervision in 2022

¹ ASX announcement 'Coal Resource and Reserve Upgrade for Ovoot Coking Coal Project' of 31 July 2013.



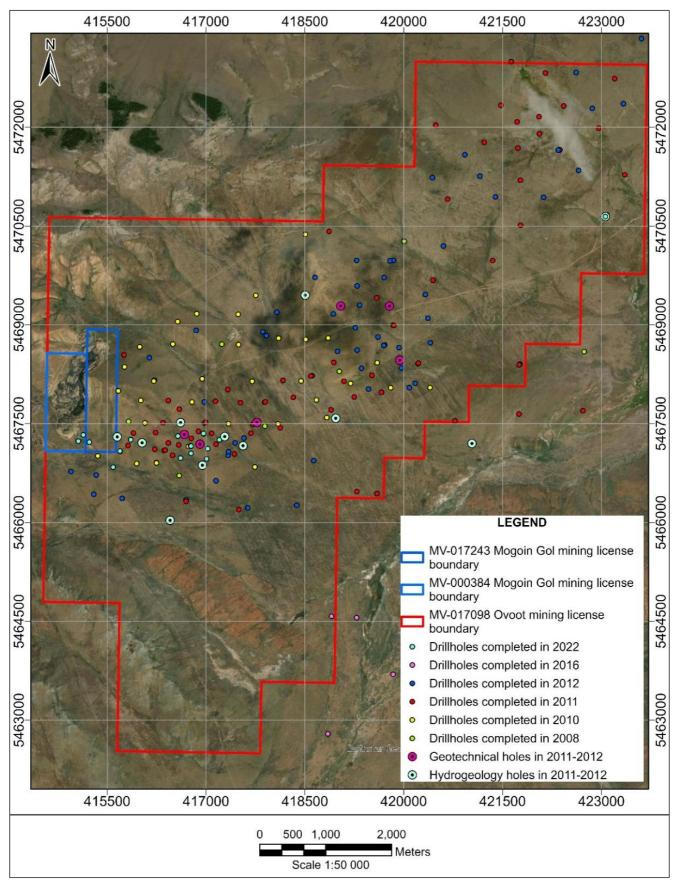


Figure 4. Map showing drillhole locations



Sampling, sub-sampling and assaying techniques

New coal quality information incorporated into the updated Coal Resource estimate were obtained from the drilling program conducted in 2022 that was supervised by SRK.

Samples were collected from coal plies, stone partings, seam roof and floor according to following steps:

- The rig geologists wrapped all coal core samples with aluminium foil and plastic and placed them into
 core trays immediately after completing each drilling run at the drilling sites. Wrapped coal cores were
 stored in the cooler storage area at the KK field camp until geophysical logs had been acquired and the
 log depths had been reconciled according to the geophysical logs.
- After the coal intersections had been sampled and downhole geophysics had been completed, the corrected depths were provided to the geologist.
- Sample intervals were selected according to lithology for raw coal quality testing. The coal sampling was
 done on a ply basis where a ply consists of similar coal lithotypes (that is, bright coal versus dull coal) or
 where stone partings separate coal plies.
- Plies that were less than 2 m in thickness were sampled separately. Where a coal ply was greater than 2 m thick, several 2 m sub-ply samples were taken until the ply had been fully sampled. For example, a 4.5 m ply was sampled in three samples: two samples of 2 m thickness and one sample of 0.5 m thickness.
- Stone partings that were less than 0.2 m thick were included in the ply being sampled unless it was clear the stone partings were at the ply boundaries.
- Stone partings that were greater than 0.2 m but less than 0.5 m thick represented a parting and were sampled as individual samples.
- Stone partings greater than 50 cm were not sampled.
- Stone samples of coal seam roof and coal seam floor were collected from each seam cored.
- The core samples were doubled bagged in strong plastic bags and sealed with plastic packaging tape. The sample ID and depth interval were marked with permanent pen on the outside bag.

The core samples per borehole for the 2022 drilling program are summarised in Table 4.

Hole ID	Core	Drilled Depth (m)										
	Size	Coal			Rock			Total				
		#	m	kg	#	m	kg	#	m	kg		
DH401R2	HQ	9	18.10	43.60	3	1.30	5.90	12	19.40	49.50		
DH402	HQ	12	22.00	71.75	2	0.60	3.35	14	22.60	75.10		
DH403	HQ	1	1.40	2.60	2	0.60	2.32	3	2.00	4.92		
DH404	HQ	5	6.10	22.12	8	4.20	18.24	13	10.30	40.36		
DH405	HQ	14	17.85	58.44	10	5.45	24.59	24	23.30	83.03		
DH406R	PQ	24	45.30	248.48	7	2.90	21.52	31	48.20	270.00		
DH407	HQ	27	47.45	156.94	15	5.50	31.30	42	52.95	188.24		
DH408	PQ	26	49.30	267.30	13	4.40	36.10	39	53.70	303.40		
DH409	HQ	10	20.40	50.10	1	0.30	1.10	11	20.70	51.20		
DH409R	HQ	9	18.60	61.50	1	0.80	3.40	10	19.40	64.90		
DH412	HQ	11	22.60	64.30	2	0.60	4.40	13	23.20	68.70		
DH413	HQ	5	8.65	17.20	2	0.60	2.60	7	9.25	19.80		
MG223	HQ	10	18.10	48.10	3	1.40	5.75	13	19.50	53.85		
Total		163	295.85	1,112.43	69	28.65	160.57	232	324.5	1,273.0		

Table 4. Core sample quantities from 2022 exploration drilling program

A testing and analysis program was conducted primarily at the SGS IMME Mongolia LLC laboratory in Ulaanbaatar, Mongolia. The program included separate regimes for sample preparation and separate testing of HQ sized coal core, HQ sized roof and floor dilution core, PQ sized coal, and PQ sized roof and floor dilution core.



Sample preparation and testing included for:

- Drop shatter, dry tumbling, hand knapping and dry sizing.
- Wet tumbling and wet sizing.
- Float/sink over a range of specific gravities.
- Testing of raw coal samples for RD proximate analysis, TS, CSN, GCV, P, and G.
- Testing of float/sink fractions for ash, CSN and P.
- Testing of clean coal composites for proximately analysis, TS, CSN, GCV, HGI, ultimate analysis, G, Gieseler fluidity, Arnu dilation, Sapozhnikov X and Y values, and ash analysis (**XRF**).

The SGS IMME Mongolia laboratory has an internal quality control system of inserting certified reference materials and testing of pulp repeats for the moisture, ash, VM, TS, RD, GCV, G, and Ultimate analysis. SRK was provided with the QAQC report and control charts and was satisfied with the results.

QA/QC (quality assurance / quality control) checks on the analysis results from the SGS IMME Mongolia LLC laboratory were conducted on pulp sample duplicates by the GeoAnalytic LLC laboratory in Ulaanbaatar, Mongolia. Out of total 163 analysed coal samples, 10 pulp duplicate samples (6%) were submitted as part of the laboratory testing program and tested for moisture, ash, VM, FC, TS, GCV and RD on air dried basis, and CSN. The QAQC results were satisfactory and confirmed that the data were suitable for use in the Coal Resource estimate.

Data verification and validation

All data were checked for completeness in terms of lithology, geophysical and core recovery records and checked against core photography. Boreholes with complete data (such as verified collar survey coordinates, lithological descriptions, downhole geophysical surveys and core photographs) were classified as Structure Points of Observation and used for seam structure modelling and Coal Resource estimation.

Boreholes with core recovery over 90% and laboratory analyses such as moisture, ash, VM, FC, TS, GCV, CSN and RD with complete QA/QC were uploaded to the database as Quality Points of Observation for coal quality modelling and Coal Resource Estimation.

Structural and coal quality modelling

Geovia Minex software was used to develop a gridded seam model (GSM) for the Ovoot deposit. This model was then used to estimate the Coal Resource. After compiling a database of exploration data, this was uploaded to Minex where its available tools were used to validate the data.

The geological model was developed using drilling data, topographic surface data, and fault interpretation. In total, data from 196 boreholes within the license area and 72 boreholes from the adjacent Mogoin Gol mine area were used as Structure Points of Observation. Out of the 196 Structure Points of Observation within the Ovoot license area, 104 of these also qualified as Quality Points of Observation.

SRK used the Split/Merge method to manage the relationship between the main and subordinate seams and for interpolation and extrapolation of coal intervals missing in some boreholes. The seam package is split into component plies as is shown in Figure 1, with an Upper Seam comprising eight plies and a Lower Seam comprising four plies. The modelled floors of the Upper and Lower coal seam packages are shown in Figure 5.

The coal RD was determined based on 891 samples. The Preston-Sanders equation was used for determination of in-situ RD from air dried RD. In-situ moisture was assumed 2.9%. Average in-situ RD was determined as 1.43 g/cm³.



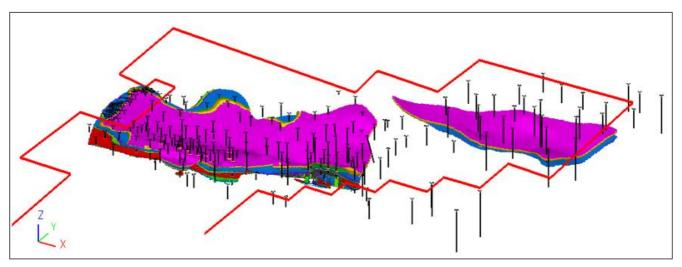


Figure 5. Modelled floor of Upper and Lower coal seam packages (viewed from the southeast)

Coal Resource classification criteria

The Ovoot seam structure is geometrically and structurally complex (basement onlap, unconformities, faults, seams lensing in and out) at the southern and southeastern parts of the deposit. In terms of the deposits structure setting, the Coal Resource category boundary is delineated with focus on Structure Points of Observation for each coal seam and confidence in structure interpolation. Similarly, the assignment of Coal Resource categories is based on confidence in data and coal seam correlation, and continuity of seam structure and quality.

The following classification criteria were applied to Coal Resource categorisation as Measured, Indicated or Inferred, and example of how this has been applied is shown in Figure 6.

- Measured Resource category is assigned to areas where structure continuity is demonstrated in high confidence and the Structure Point of Observation maximum spacing is 500 m. The Measured Resource is not extrapolated beyond Structure Points of Observation.
- Indicated Resource is assigned to an area where seam structure interpretation is well defined, and drillhole spacing is between 500 m and 1,000 m.
- Inferred Resource boundary is assigned to areas with lower confidence data. A 50m buffer zone along
 the southern faults was also assigned to the Inferred category. In addition, the Coal Resource between
 the base of weathering (BHWE) and top of Jurassic (TUJU) surface is classified as Inferred due to the
 uncertainty associated with the coal qualities above the base of weathering in particular, air dried
 moisture and Crucible Swelling Number (CSN) qualities show higher variability in zones between the
 BHWE and TUJU surfaces, however SRK observed areas where coal retained coking properties,
 although deterioration of coal quality is evident with increasing weathering intensity.



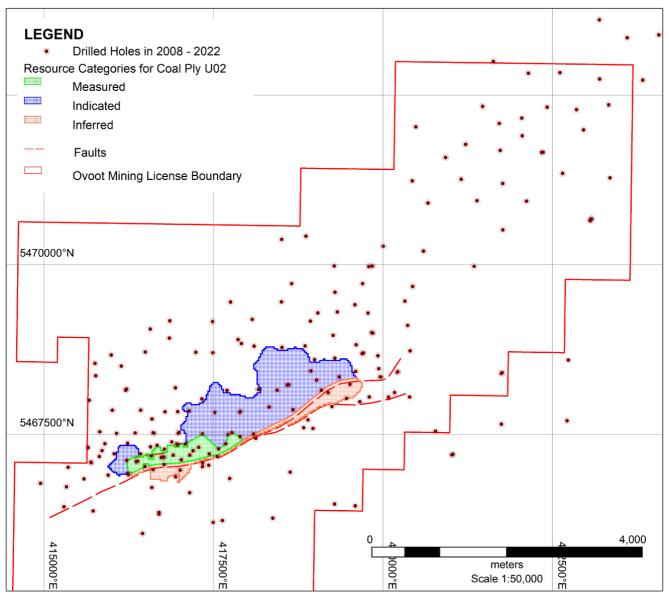


Figure 6. Example of Coal Resource Categories, across Coal Ply U02

Comparison with prior Coal Resource estimate

The detailed assessment of ply correlations based upon existing data and new data collected from the 2022 exploration drilling program has been instrumental in correcting previously flawed modelling of the seam measures in the southwest of the license area and into the adjacent Mogoin Gol mine workings.

Although the Total Coal Resource estimated has decreased as result of this, importantly the modelled quality of the coal has improved significantly, with raw ash reducing by approximately 21% to an average of 20.0% (ad) and average CSN increasing approximately 15% to an average of 7.5. Details of this are shown in Table 5.

SRK compared its current Coal Resource estimate (2024) with the previous estimate prepared by Xstract (2013). The main differences between the estimates are due to:

- A revised correlation by SRK of the deposit coal seams which eliminates 'phantom' coal from the OVB seam. The revised coal seam correlation has considered signatures observed in geophysical logs as well as coal quality features.
- Application of cut-off parameters for seam thickness and raw ash. SRK applied a minimum thickness of 0.3 m and maximum ash (ad) of 45%. Xstract applied a minimum seam thickness of 0.1 m and did not apply any coal quality cut-offs.



- Minimum core recovery. SRK applied requirement for 90% core recovery for resulting valid samples to be incorporated as Quality Points of Observation, whereas Xstract applied requirement for 85%.
- Application by SRK of more conservative Coal Resource classification criteria, with consideration given to the apparent complexity of seam structure and geometries in the deposit, and removal of isolated 'spotted dog' areas of Measured Coal Resources.
- SRK limited the Measured Resource category to areas where structure continuity is demonstrated in high confidence and the Structure Point of Observation maximum spacing is 500 m, and did not extrapolate beyond Structure Points of Observation. In the previous Coal Resource estimate, Xstract also used a maximum spacing of 500 m between Structure Points of Observation to limit the Measured Resource, but applied an effective maximum 250 m radius around points of observation, which extrapolated beyond the Structure Points of Observation.
- SRK incorporated a 50 m buffer zone along the southern fault with Coal Resource modelled within this area assigned to the Inferred Resource category.
- SRK classified the Coal Resource between the base of weathering (BHWE) and the top of Jurassic (TUJU) surface as Inferred due to the uncertainty associated with the coal qualities above the base of weathering – in particular, moisture air dried and CSN show higher variability in zones between the BHWE and TUJU surface.

Coal		Coal	Xstract (2013)			SRK (2024)			Coal Resource
Resource Area	Seam ID	Resource Category	Coal Resource (Mt)	Ash (ad) (%)	CSN	Coal Resource (Mt)	Ash (ad) (%)	CSN	(Mt) Difference (%)
	Upper	Measured	77.4	19.0	6.9	88.6	16.8	7.5	14%
	Lower	Measured	102.1	26.5	6.2	10.9	26.1	7.5	-89%
	OVB	Measured	17.5	35.1	6.4	-	-	-	-100%
	Subtotal		197.0	24.3	6.5	99.5	18.4	7.5	-49%
	Upper	Indicated	9.8	19.0	7.4	67.7	18.4	7.5	591%
Main	Lower	Indicated	28.1	30.7	6.0	9.6	27.7	7.0	-66%
	OVB	Indicated	9.0	31.1	6.7	-	-	-	-100%
	Subtotal		46.9	28.3	6.4	77.3	20.3	7.5	65%
	Upper	Inferred	1.1	20.4	7.4	14.3	20.7	6.5	1200%
	Lower	Inferred	3.0	32.0	6.0	0.7	25.6	7.5	-77%
	Above BHWE	Inferred	5.1	28.7	0.0	4.0	24.3	3.5	-22%
	Subtotal		9.2	28.8	2.8	19.0	21.6	6.0	107%
	Subtotal Main Area		253.1	25.2	6.3	195.8	19.5	7.0	-23%
	Upper	Indicated	18.2	26.9	8.0	23.6	24.5	8.0	30%
	Lower	Indicated	7.2	23.2	8.0	-	-	-	-100%
	Subtotal		25.4	25.9	8.0	23.6	24.5	8.0	-7%
Northeast	Upper	Inferred	1.1	34.7	7.5	0.02	25.1	6.0	-98%
	Lower	Inferred	1.5	23.4	8.0	-	-	-	-100%
	Subtotal		2.6	28.2	7.8	0.02	25.1	6.0	-99%
	Subtotal Northeast		28.0	26.1	8.0	23.6	24.5	8.0	-16%
	TOTAL		281.1	25.3	6.5	219.4	20.0	7.5	-22%

Table 5. Comparison of Xstract (2013) and SRK (2024) Coal Resource estimates

Apart from the changes disclosed in this announcement, all other material assumptions underpinning the previous Coal Resource study continue to apply.



Coal Reserve Estimate

SRK were engaged to prepare an updated Coal Reserve Estimate for the Ovoot Coking Coal Project based upon the updated Coal Resource estimated within mining license MV-017098, and in consideration of the updated truck transportation and rail logistics plans to facilitate delivery of washed product coal to customers in northern China.

In preparing this, SRK reviewed a significant amount of historical and recent material prepared by third-parties, particularly in relation to the infrastructure planned to support the forecast operations, and worked closely with Aspire personnel to guide preparation of pit optimisation, design, scheduling and project cost modelling.

The total Coal Reserve within the Ovoot mining license is estimated to be 130.1 Mt, on basis of assumed in-situ moisture of 2.9% (ar). Within this the Proved Coal Reserve is estimated at 76.8 Mt, and the Probable Coal Reserve is estimated at 53.3 Mt. Detail is shown in Table 6 and Table 7.

Marketable Coal Reserves were estimated on the basis of yield equation determined through LIMN simulation prepared by Sedgman Pty Ltd (**Sedgman**), targeting a 9.0% ash (ad) product at an assumed 10.0% moisture (ar). The total Marketable Coal Reserve is estimated to be 97.9 Mt, including 60.0 Mt Proved and 37.9 Mt Probable.

All tonnages exist above 350 m depth of cover and have not included for any extraction of the Lower Seam in its entirety, nor any coal from the Upper Seam deeper than 350 m by either open pit or underground methods.

Coal Reserve Category	Coal Reserves (M _{ad} = 0.53%) ROM Mt	Coal Reserves (M _{ar} = 2.9%) ROM Mt	Marketable Coal Reserves (A _{ad} = 9.0%, M _{ar} = 10.0%) Mt
Proved	75.0	76.8	60.0
Probable	52.0	53.3	37.9
TOTAL	127.0	130.1	97.9

Table 6. Summary of Coal Reserves as at 13 November 2024

Table 7. Summary of Coal Reserves by depth from surface as at 13 November 2024

Coal Reserve Category	Depth (m)	Coal Reserves (M _{ad} = 0.53%) ROM Mt	Coal Reserves (M _{ar} = 2.9%) ROM Mt	Marketable Coal Reserves (A _{ad} = 9.0%, M _{ar} = 10.0%) Mt
	0-100	8.1	8.3	7.4
Bround	100-200	49.7	50.9	40.3
Proved	200-300	16.0	16.3	11.4
	300-350	1.2	1.2	0.7
Sub-total		75.0	76.8	60.0
	0-100	4.5	4.6	3.7
Probable	100-200	35.5	36.3	26.1
FIUDADIE	200-300	11.8	12.1	8.0
	300-350	0.2	0.3	0.1
Sub-total		52.0	53.3	37.9
TOTAL		127.0	130.1	97.9

The Coal Reserve estimation for the Ovoot Project presented in this announcement has been carried out and reported under the principles and guidelines of the Australasian Code for Reporting Exploration Results, Mineral Resources and Ore Reserves (The JORC Code 2012).

The information within this announcement that relates to Coal Reserves is based upon information compiled by Mr Petr Osvald, a Competent Person who is a Member of The Australasian Institute of Mining and Metallurgy (Member № 990524). Mr Osvald is a full-time employee of SRK Consulting MGL LLC.

Mr Osvald graduated at Mining University VSB Ostrava in 1989 and has been directly involved in geological research and mineral and coal exploration and mining for 35 years. He has sufficient experience which is relevant to the style of mineralisation and type of deposit under consideration and to the activity being undertaken to qualify as a Competent Person as defined in the 2012 Edition of The JORC Code.

Mr Osvald consents to the inclusion in this announcement of the matters based on his information in the form and context in which it appears.



Coal Reserve model preparation

The Coal Resource gridded seam model which had been prepared in Minex software was exported to CSV file and imported into Datamine Studio OP software as a starting point for Coal Reserve model preparation. Validation conducted in both Microsoft Excel and Datamine Studio OP confirmed complete compliance in terms of both quantities and qualities between the two versions of the Resource Model, with zero variation.

The following parameters were then used to convert from the Resource Model to the Reserve Model using Datamine Studio OP:

- Recoverable coal thickness of 0.3 m was applied;
- Minimum separable interburden thickness of 0.2 m was applied;
- Coal seam roof and floor losses of 0.05 m was applied;
- Coal seam roof and floor dilution of 0.05 m was applied; and
- ROM coal qualities were adjusted on basis of losses and dilution, with dilutant qualities based upon regression of interburden sample analyses results.

As the result of applying these parameters, in comparison to the Resource Model quantities, total coal loss amounted to 3.2%, and total dilution amounted to 5.0%. Quantities and qualities were compared by ply between the Resource Model and Reserve Model, and no abnormalities of concern were found.

In comparison to the previous Coal Reserve estimate² by Xstract (2013), the minimum separable interburden thickness was reduced from 0.3 m to 0.2 m in recognition that smaller, more selective mining equipment would be included in schedule. A minor reduction in Run-of-Mine coal tonnage and minor decrease to Run-of-Mine coal ash content results from this.

Coal Reserve classification criteria

The following classification criteria were applied to Coal Reserve categorisation as Proved or Probable:

- Proved Reserve category is assigned to coal scheduled to be mined from where Measured Resource categorisation has been applied.
- Probable Reserve category is assigned to coal scheduled to be mined from where Indicated Resource categorisation has been applied.
- No categorisation is assigned to coal scheduled to be mined from where Inferred Resource categorisation has been applied, or no Resource categorisation has been applied.

Pit optimisation

Datamine Studio NPVS software was used to perform pit optimisations to identify optimum pit development progression and potential limits. Inputs were applied regarding:

- Mining costs, which varied by lithology and depth;
- Overall pit slope angles, which varied between Quaternary and Jurassic layers;
- Processing costs and recoveries, based upon output from the Front End Engineering Design (FEED) study prepared by Sedgman; and
- Assumed mine gate prices for washed coking and raw (weathered) thermal coal products.

The nested pit shells produced from the pit optimisation provided guidance on the most economic development sequence for the pit. Further pit optimisation using smaller steps in revenue factor were used to fine tune determination of the initial Starter Pit location and development sequencing, which confirmed the location considered previously into which exploration boreholes were targeted in Q4 2022.

Overall pit slope angles were decreased slightly in comparison to those incorporated into the previous Coal Reserve estimate prepared by Xstract (2013). This was on basis of advice received from SRK, who were able to review additional geotechnical data than was available at the time of the previous estimate. Previously, overall pit slope angles of 35 degrees and 45 degrees were used in weathered and fresh rock domains, whereas in the

² ASX announcement 'Coal Resource and Reserve Upgrade for Ovoot Coking Coal Project' of 31 July 2013.



updated estimate slope angles of 32 degrees and 43 degrees were used in weathered and fresh rock domains. This has as slight impact on stripping ratio and hence cost to access the coal.

Pit and Dump Design

Based upon results from the pit optimisation process, pit and dump designs were created in accordance with a phased pit development sequence. Datamine Studio NPVS software was used to prepared designs with intent to maximise the in-pit dumping of overburden to minimise ex-pit disturbance, haul distance and mining costs. The overburden dumps were designed inclusive of the forecast coal reject volumes, which are planned to be codisposed with the mined overburden. Plan view of the LOM pit and dump design is shown in Figure 7, and cross sections and long section through this are show in Figure 8 through Figure 10.

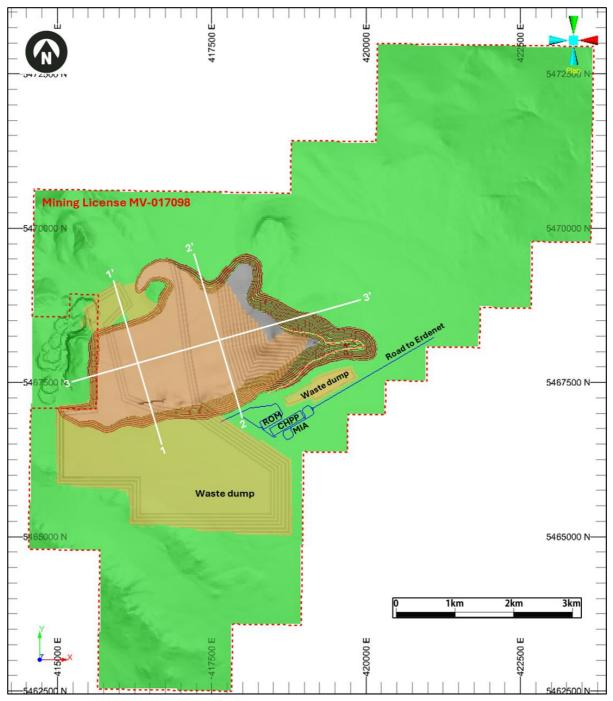


Figure 7. Life-of-Mine Pit and Dump Design



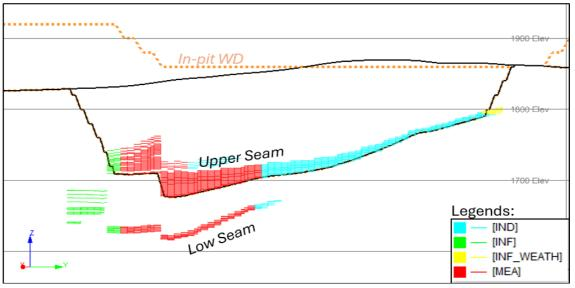


Figure 8. Cross Section 1-1' with 3x vertical exaggeration




Figure 9. Cross Section 2-2' with 3x vertical exaggeration

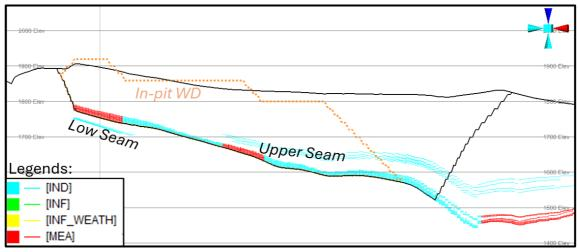


Figure 10. Long Section 3-3' with 3x vertical exaggeration



Mine Scheduling

The LOM schedule was prepared based upon the following key inputs:

- Coal processing, transportation and sales are scheduled to commence from Q4 2026, with construction
 of paved road and CHPP to be commissioned in advance of this; and
- An initial mining and processing rate of 1.5 Mtpa is to be gradually increased year-on-year to 2.5 Mtpa, and following modular expansion of the onsite CHPP, increased to 5.0 Mtpa.

The mine scheduling was prepared with monthly granularity for pre-stripping activities ahead of coal production, and for the first five years of coal production. The subsequent five years activity were scheduled on a quarterly basis, and the remainder of the LOM schedule was prepared on basis of annual periods. Figure 11 shows the annual ROM coking coal production scheduled and incremental (annual period) stripping ratio by year across the LOM plan.

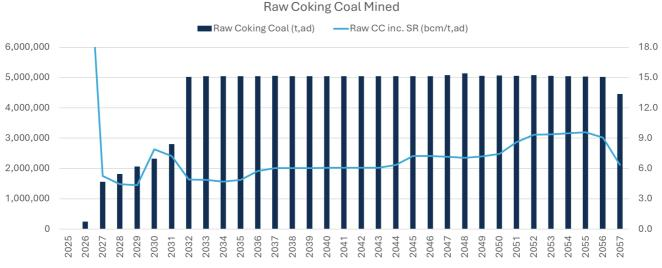


Figure 11. Schedule of Coking Coal Mined (t,ad) per annum

The forecast ROM coking coal production schedule broken down by Resource and Reserve categorisation is shown in Figure 12. Within the production schedule underpinning estimate of the updated Total Coal Reserve of 130.1 Mt, is a further 14.t Mt of coking coal not part of the Coal Reserve, having been intersected in areas of Inferred Resource. This represents approximately 10% of the ROM Coking Coal scheduled to be mined.

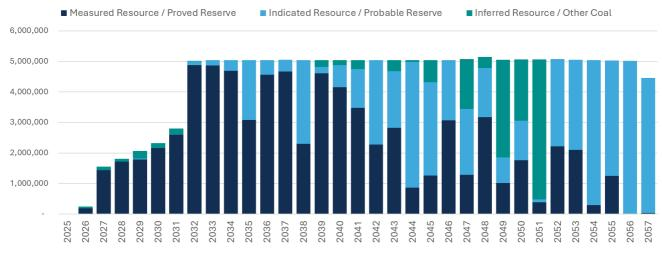
Scheduled mining of coking coal from Inferred Coal Resource areas is mostly in late stages of the LOM schedule when discount factor has significant impact on its present value. This coal is predominantly located in the eastern extreme of the LOM pit shell, and if further exploration determines that coal does not indeed exist here, the pit development can be adjusted to avoid mining the overburden overlying it, and excavation capacity can be redirected to coal from Measured and Indicated Resource areas ahead of it in schedule.

The reason that this coal from Inferred Mineral Resource is mined predominantly in schedule between 2049 and 2050 is as result of the phased pit development sequence of a 2-dimensional deposit which has sequenced mining activity from most to least economically attractive areas, principally driven by product stripping ratio (derived from ROM stripping ratio, ROM coal ash, and hence expected product yield).

The 3.6 Mt of thermal coal scheduled to be mined across the LOM schedule is also not considered as Coal Reserve, given the Inferred Resource categorisation of coal above the base of weathering. The volume and value of this coal has minimal impact on the project economics. In summary, within the production scheduled, of the total coal mined 52% is scheduled from areas of Measured Resource and is considered Proved Reserve, 36% is scheduled from areas of Indicated Resource and is considered Probable Reserve, and 12% is scheduled from areas of Inferred Resource and is not classified as Coal Reserve.

There is a low level of geological confidence associated with Inferred Mineral Resources and there is no certainty that further exploration work will result in determination of Indicated Mineral Resources or that the production target itself will be realised.



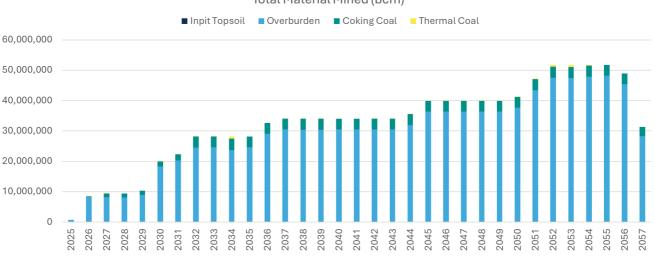


ROM Coking Coal Production by Year and Resource / Reserve Category

Figure 12. ROM Coking Coal Production by Year and Resource / Reserve Category

Figure 13 outlines the annual total material mined, accounting for all prime materials excavated. Mining was scheduled on basis of first principles assessment of the productivity of models of hydraulic excavators considered, in combination with the models of mining trucks also considered for use. The first principles productivity calculations were reconciled with known productivities for such combinations observed in Mongolian coal mines.

Scheduling of in-pit haulage was prepared based upon calculated pit centroid to dump centroid paths, which were then simulated using RPM Global TALPAC-3D software for the various combinations of truck and excavator models considered. Ultimately this determined the number of mining trucks required to support the scheduled excavator fleet.



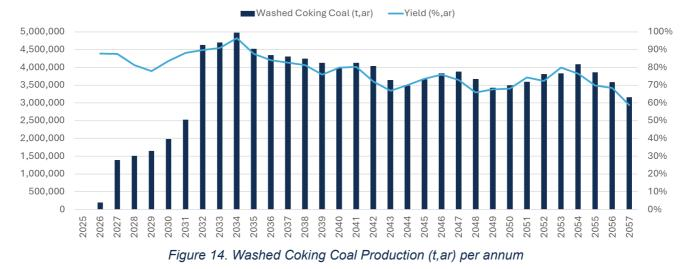
Total Material Mined (bcm)

Figure 13. Schedule of Total Material (bcm) Mined per annum

The scheduled washed coking coal production per annum is shown in Figure 14, along with forecast yield on an as received moisture basis. The target product ash is 9.0% (ad), which is reduced from 10.0% (ad) in the previous Coal Reserve estimate. All ROM coking coal mined is scheduled to be washed, whereas low ash ROM coking coal was bypassed in the previous Coal Reserve estimate. Product moisture has been assumed to be 10.0% (ar), per the Front End Engineering Design (FEED) study prepared by Sedgman, and the ROM moisture was assumed 2.9% per the modelled in situ moisture. The yield forecast is based upon yield / ash sensitivity regression analyses performed by Sedgman, expanding on work previously prepared on sample data from 2011 exploration drilling to include sample data obtained from the 2022 exploration drilling.



Washed Coking Coal Production



Capital and Operating Cost Forecast

Forecast capital and operating costs were collated in Microsoft Excel in alignment with the LOM production schedule output from the Datamine Studio NPVS software.

The forecast capital expenditure to first revenue is shown in Table 8. This capital expenditure includes for:

- All infrastructure to be funded by Aspire to commence operations as intended and scheduled; and
- All equipment necessary to enable owner operation of mine, CHPP, truck transportation and coal transloading from road trucks to rail wagons.

Beyond this initial capital expenditure, further capital expenditure to expand and maintain infrastructure, and expand and replace the equipment fleets, is modelled as funded by the free cash flow generated.

Capital costs were input based upon:

- Third-party estimates for phased infrastructure construction, in alignment with the FEED studies, Basic Engineering Design (BED) studies and Feasibility Studies completed on the major underlying infrastructure including CHPP, Erdenet Rail Terminal (ERT), Transportation Hub and Rest Stops, new and upgraded road, and minesite infrastructure; and
- Quotations from vendors for production, ancillary and support equipment for use in mining, processing and transportation operations.

Category	Amount (USD m)
Mining Infrastructure	32.5
Mining Equipment	26.6
CHPP Infrastructure	61.1
CHPP Equipment & Spares	4.2
Transportation Infrastructure	17.7
Transportation Equipment	44.1
Logistics Infrastructure	25.6
Logistics Equipment	0.6
Other	2.4
TOTAL	214.8

Table 8. Forecast capital expenditure to first revenue



Total forecast operating expenditure per annum is shown in Figure 15. This operating expenditure includes for the cash costs scheduled to facilitate:

- Owner-operation across the mining, processing, truck transportation and rail transloading;
- Corporate overhead and site administration expenses across the three main project sites (Ovoot Coal Mine, Transportation Hub and Erdenet Rail Terminal);
- Logistics (railing) of coal from the Erdenet Rail Terminal to Erlian, China; and
- Sales costs including but not limited to Mongolian royalties, cross border fees and insurances, and Chinese import duty and VAT.

Operating costs were input based upon:

- Third-party estimates for infrastructure operation in alignment with the FEED, BED and Feasibility Studies completed in relation to the planned underlying infrastructure;
- Advice from vendors and Original Equipment Manufacturers with regard to equipment scheduled preventative maintenance, major overhauls and other aspects of equipment operation;
- Detailed simulation of mine production equipment and road truck operating hours and fuel consumption;
- Vendor quoted prices for consumable items such as fuel, explosives, and contracted services;
- Client in-house knowledge of the labour market and minor administrative expenses; and
- Published tariffs in relation to state regulated water and electricity consumption and capacity charges, as well as government taxes, fees and royalties.

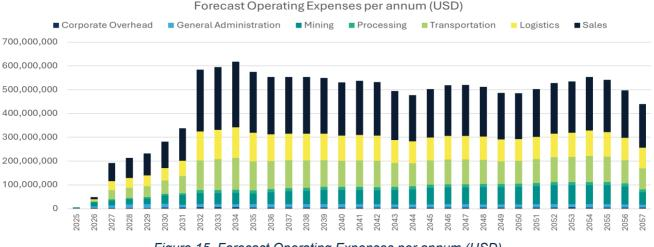


Figure 15. Forecast Operating Expenses per annum (USD)

Funding Assumptions

Conservative funding assumptions were applied as follows within the discounted cashflow model:

- The cash and cash equivalents, investments in bonds and bond receivables currently held by the Company (USD 14.9 million as at 30 September 2024) were not included.
- An initial USD 220 million of funding is required to facilitate infrastructure construction and sufficient working capital ahead of revenue generation. This was assumed funded in the discounted cashflow model by a combination of equity (USD 60m, 27%) and debt (USD 160m, 73%). The funding strategy being implemented is focused on evaluating options with debt-to-equity ratios that would improve NPV and reduce dilution to shareholders.
- Debt disbursement was modelled on basis of drawdown of USD 40m at the beginning of 2025, and further USD 120m at the beginning of 2025. A loan term of 7 years following an initial 2-year grace period on principal repayments was assumed, with 9% p.a. interest applied on principal amounts outstanding from the initial disbursement.



- Sustaining capital expenditure (e.g. for equipment fleet replacement) and capital expenditure in support of scheduled expansion to production rates (e.g. for additional fleet and infrastructure) did not require funding in the model, on basis that the free cash flow was sufficient to fund this.
- The capital expenditure required to develop the necessary road infrastructure to support the planned operations will be raised by a different entity, a special purpose vehicle (SPV), and recovered under toll fee arrangement. Toll fee payment has been incorporated into the operating costs within the discounted cashflow model. The value of the toll fee was calculated based upon the road capital and operating costs estimated by Gobi Infrastructure Partners LLC, with margin as advised by Development Finance Asia to enable the SPV achieve sufficient IRR to attract the necessary investment.

Revenue Forecast and Economic Cut-off

Revenue incorporated into the same Microsoft Excel model in which capital and operating costs were forecast, with two main revenue streams scheduled:

- Revenue for washed 'fat' coking coal was assumed to be USD 230 per tonne on a Delivered Duty Paid (DDP) basis in Erlian, China. This pricing aligns with forecast price advised by Fenwei for the same quality of washed coking coal product delivered to Erlian in 2026 for ultimate consumption in Hebei province in northern China. This represents the landed cost upon import into China. To deliver coal to this location, the seller is responsible for payment of Chinese import duty and VAT, as well as Mongolian export royalty calculated on the netback sales price Free On Rail (FOR) at the port of export.
- Revenue for raw thermal coal, a byproduct resulting from mining of weathered coal intercepted in the
 process of accessing raw coking coal, was assumed to be MNT 50,000 per tonne on a Free On Truck
 (FOT) minegate basis (equivalent to USD 14.73 per tonne). This is in alignment with current prices
 received for mine gate sale of equivalent product from the neighbouring Mogoin Gol coal mine for use in
 local power and heating plants. This price is subject to domestic coal sales royalty on revenue per current
 Mongolian legislation.

In combination with the combined capital and operating costs, the forecast revenue resulted in no economic cutoff being applied in determination of the Coal Reserves, with the cumulative NPV increasing through the LOM schedule without plateauing or decreasing.

The forecast NPV was calculated by summation of annual post-tax forecast discounted cash flows across the scheduled Life-of-Mine, starting from the commencement of construction expenditure in 2025 (Year 1) though until the forecast completion of the Life-of-Mine schedule in 2057 (Year 33).

A standard formula, $NPV = \sum_{t=0}^{n} \frac{CFt}{(1+i)^{t}}$ was used, where **CF** represented post-tax net cash flow in each

annual period, i represents the assumed discount rate (10%) and **t** represents the period number, being 0 in Year 1 (2025) and 32 in Year 33 (2057). The undiscounted annual cash flows used are shown in **Error! Reference source not found.**



Forecast Cash Flow (USD millions)

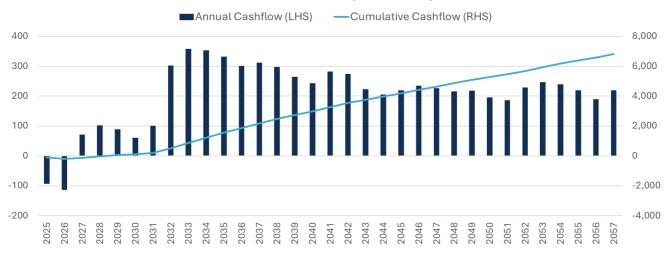
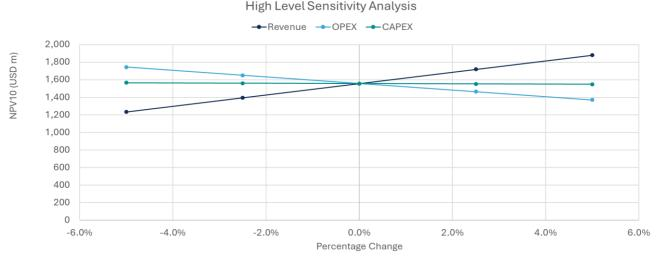


Figure 16. Forecast Cash Flow (USD millions) per annum

Sensitivity Analyses

Broad sensitivity analysis was performed at a high level, assessing the impact of fluctuation of Revenue, Operating Costs and Capital Costs, separately. Results from this sensitivity analysis indicate that the forecast NPV₁₀ is most susceptible in order of magnitude to decrease in Revenue (i.e. reduced selling prices), increase in Operating Costs and then increase in Capital Costs. Further sensitivity analyses will be performed in preparation of an Independent Technical Report. How sensitive the project NPV is to these inputs is shown in Figure 17 where inputs are varied by $\pm 5\%$ across the whole of the LOM schedule.





Comparison with prior Coal Reserve estimate

In the previous Coal Reserve estimate prepared by Xstract (2013), the Coal Reserve estimated contained Probable Reserves only (100%). In the updated Coal Reserve estimate prepared by SRK, even with application of more conservative Coal Resource categorisation, the estimated Coal Reserve includes Proved Reserves (59%) and Probable Reserves (41%), on basis of an increased level of confidence in deliverability to market on basis of the updated transportation plans.

The Total Coal Reserve in the updated estimate has been reduced by 49% in comparison to the previous estimate, with the main reasons for this as follows:

• The updated Coal Resource upon which the updated Coal Reserve estimate was based decreased by 22%, thus the quantity of coal available for conversion from Coal Resource to Coal Reserve was less.



• In the updated Coal Reserve estimate, coal from the Lower Seam was excluded, whereas this had been included in the previous Coal Reserve estimate.

This was deliberate, to reduce stripping ratio, maximise in-pit overburden dumping, reduce haulage distances, reduce operating and capital costs, and minimise the surface area disturbed by mining.

• Underground mining, of either the Lower Seam or any coal below 350 m depth of cover was not considered in the updated Coal Reserve estimate, whereas underground mining of coal had been considered in the previous Coal Reserve estimate.

Future underground mining of the Lower Seam, and the Upper Seam below 350 m depth of cover, appears feasible, but further detailed work is required to fully evaluate this. Project development focus is on the lower ash and higher yielding Upper Seam most easily accessed via open pit mining methods.

The forecast stripping ratio in the previous Coal Reserve estimate was 7.7 bcm of overburden per ROM tonne of coal. In the updated Coal Reserve estimate, this is reduced to 6.5 bcm of overburden per ROM tonne of coal.

Apart from the changes disclosed in this announcement, all other material assumptions underpinning the previous Coal Reserve study continue to apply.



Table 1 – Checklist of Assessment and Reporting Criteria (The JORC Code, 2012 Edition)

The following table provides a summary of important assessment and reporting criteria used for the Ovoot Coal Mine in accordance with the Table 1 Checklist of Assessment and Reporting Criteria, in The Australasian Code for the Reporting of Exploration Results, Mineral Resources and Ore Reserves (The JORC Code) 2012 Edition.

Section 1: Sampling Techniques and Data

(Criteria in this section apply to all succeeding sections.)

Criteria	Explanation	Commentary
Criteria Sampling Techniques	 Nature and quality of sampling (e.g. cut channels, random chips, or specific specialised industry standard measurement tools appropriate to the minerals under investigation, such as downhole gamma sondes, or handheld XRF instruments, etc.) These examples should not be taken as limiting the broad meaning of sampling. Include reference to measures taken to ensure sample representativity and the appropriate calibration of any measurement tools or systems used. Aspects of the determination of mineralisation that are Material to the Public Report. In cases where 'industry standard' work has been done; this would be relatively simple (e.g. 'reverse circulation drilling was used to obtain 1 m samples from which 3 kg was pulverised to produce a 30 g charge for fire assay'). In other cases, more explanation may be required, such as where there is coarse gold that has inherent sampling problems. Unusual commodities or mineralisation types (e.g. submarine nodules) may warrant disclosure of detailed information. 	 Exploration at Ovoot Coking Coal Project was carried out in from 2008 to 2022 on mining licence MV-017098. A total of 220 boreholes were drilled for a total of 46,220.55 drilled metres, as follows: In 2008, 8 boreholes were drilled for a total of 1,888.0 m. In 2010–2012, 192 boreholes were drilled for a total of 42,354.15 m. In 2016, a further 4 non-cored boreholes were drilled for a total of 423 m. In 2022, 15 boreholes were drilled with a total of 1,957.4 m. SRK provided advice and technical oversight for the 2022 drilling activities at the Ovoot Project. SRK provided technical oversight and guidance during the 2022 drilling program.



		geophysical logs had been acquired and the log depths had been reconciled according to the geophysical logs.
		 After the coal intersections had been sampled and downhole geophysics had been completed, the corrected depths were provided to the geologist.
		 Sample intervals were selected according to lithology for raw coal quality testing. The coal sampling was done on a ply basis where a ply consists of similar coal lithotypes (that is, bright coal versus dull coal) or where stone partings separate coal plies.
		 Plies that were less than 2 m in thickness were sampled separately. Where a coal ply was greater than 2 m thick, several 2 m sub-ply samples were taken until the ply had been fully sampled. For example, a 4.5 m ply was sampled in three samples: two samples of 2 m thickness and one sample of 0.5 m thickness.
		 Stone partings that were less than 0.2 m thick were included in the ply being sampled unless it was clear the stone partings were at the ply boundaries.
		 Stone partings that were greater than 0.2 m but less than 0.5 m thick represented a parting and were sampled as individual samples.
		 Stone partings greater than 50 cm were not sampled.
		 Stone samples of coal seam roof and coal seam floor were collected from each seam cored.
		• The core samples were doubled bagged in strong plastic bags and sealed with plastic packaging tape. The sample ID and depth interval were marked with permanent pen on the outside bag.
Drilling Techniques	 Drill type (e.g. core, reverse circulation, open-hole hammer, rotary air blast, auger, Bangka, sonic, etc.) and details (e.g. core diameter, triple or standard tube, depth of diamond tails, face- sampling bit or other type, whether core is oriented and if so, by what method, etc.). 	 A total of 220 boreholes were drilled in the period 2008–2022. Of these, 174 boreholes were diamond drill fully and partially cored and 46 boreholes were non-cored by RC or PCD drilling. The drilling diameter for the 2008 holes was HQ initially, then was reduced to NQ diameter in the deeper parts of boreholes. The 2010–2022 core drilling used PQ and HQ diameter core with a dual-wall core barrel with a split inner tube for the below the top of the Jurassic surface. In the upper parts of boreholes in Quaternary cover (above the top of the Jurassic surface), non-core drilling was used, i.e. reverse circulation (RC) or polycrystalline diamond (PCD) methods. Most of the holes drilled from 2008 to 2022 were drilled vertically with depths ranging from 24 m to 520.0 m. The only six geotechnical holes in 2012 were drilled inclined at 65° and reached depths between 162.3 m and 410.3 m.
		• For the 2016 and 2022 drilling programs, downhole deviation surveys were conducted on boreholes to provide downhole azimuth and dip data. Downhole verticality surveys were not conducted between 2008 and 2012.
Drill Sample Recovery	 Method of recording and assessing core and chip sample recoveries and results assessed. Measures taken to maximise sample recovery and ensure representative nature of the samples. Whether a relationship exists between sample recovery and grade and whether sample bias may have occurred due to preferential loss/gain 	 SRK reviewed the core recovery of the 2008–2022 boreholes. Preliminary measurement of the core recovery was undertaken by comparison of length of core run and recovered core. Coal intervals were identified visually from the recovered core and compared and reconciled with geophysical logs. The core recovery for all drilling programs was reasonable and representative for coal quality. Overall core recovery was greater than 92%. Of the 200 boreholes drilled in 2008–2012, core recovery information was missing for 6 boreholes.
	of fine/coarse material.	 The core drilling used HQ and PQ diameter core with a dual- wall core barrel with a split inner tube to maximise the core



		sample recovery. Diamond core was reconstructed into continuous runs in core barrel split and checked against the dapth given on the core blacks, and red counts were reutingly.
		depth given on the core blocks, and rod counts were routinely carried out by the drillers.
		 Core loss within was not preferential. Core loss in coal intervals and either host rock strata or intra-seam partings was about the same.
Logging	Whether core and chip samples have been geologically and geotechnically logged to a level of detail to support appropriate Mineral Resource estimation, mining studies and metallurgical studies.	 SRK reviewed all geological data for holes drilled between 2008 and 2022. Boreholes with verified collar survey coordinates, lithological descriptions, geophysical logging, downhole surveys (deviation) and core photographs were classified as Structure Points of Observation for Coal Resource estimation.
	 Whether logging is qualitative or quantitative in nature. Core (or costean, channel, etc.) photography. The total length and percentage of the relevant intersections logged. 	• During all exploration phases, the geological logging was conducted by a rig geologist. Logging sheets contain the drilling technical log, lithology log, geotechnical log, core run record, sampling record, chain of custody, and sample dispatch form. SRK is satisfied that the logging has been undertaken to a suitable standard for the Coal Resource estimation.
		• Geological and geotechnical logging is based on downhole depth measurements of drill core and these depths are subsequently reconciled with geophysical logs. The geological interpretations are undertaken by trained personnel but are ultimately subjective. The interpretation of mineralised (i.e. coal) intervals is supported by geophysical log interpretation. All cores were photographed.
		• Logging was undertaken across the full depth of all drillholes. Geophysically logged boreholes are typically logged from the bottom of the hole to the surface. Natural gamma and density logs were acquired over the full depth of all boreholes. In some boreholes the other parameters were not surveyed through to final drilled depth because boreholes walls were prone to collapse and there was a risk that the probe could be lost in the open hole after pipes were pulled out from borehole.
Sub-sampling techniques and	 If core, whether cut or sawn and whether quarter, half or all core taken. 	 For all exploration phases, full core samples were collected. This is standard practice for coal exploration where more of each sample is required for analysis.
preparation	 If non-core, whether riffled, tube sampled, rotary split, etc. and 	 No samples were collected from the non-cored boreholes drilled in all drilling campaigns.
	 whether sampled wet or dry. For all sample types, the nature, quality and appropriateness of the sample preparation technique. Quality control procedures adopted for all sub-sampling stages to maximise representivity of samples. Measures taken to ensure that the pampling is representation of the in 	• Samples were collected from coal plies, stone partings, seam roof and floor after the coal intersections had been sampled and downhole geophysics had been completed and depths corrected. The coal sampling was done on a ply basis where a ply consists of similar coal lithotypes (that is, bright coal versus dull coal) or where stone partings separate coal plies. Stone partings that were greater than 0.2 m but less than 0.5 m thick represented a parting and were sampled as individual samples.
	sampling is representative of the in- situ material collected, including for instance results for field duplicate/second-half sampling.	• The sample preparation of core follows the standard industry practice for coal. Proximate analysis involved oven drying, coarse crushing, followed by pulverisation.
	 Whether sample sizes are appropriate to the grain size of the material being sampled. 	• The sample sizes are considered appropriate to correctly represent the nature of coal.
Quality of assay data	 The nature, quality and appropriateness of the assaying and laboratory procedures used and 	 In 2008–2012, samples were tested by three laboratories: SGS Tianjin (in China) and SGS and Stewart Mongolia LLC (both in Ulaanbaatar). All coal samples were analysed for



and laboratory tests	 whether the technique is considered partial or total. For geophysical tools, spectrometers, handheld XRF instruments, etc., the parameters used in determining the analysis including instrument make and model, reading times, calibrations factors applied and their derivation, etc. Nature of quality control procedures adopted (e.g. standards, blanks, duplicates, external laboratory checks) and whether acceptable levels of accuracy (i.e. lack of bias) and precision have been established. 	 Total Moisture (TM) % ar, Inherent Moisture (IM) % ad, Ash Content (Ash) % ad, Volatile Matter (VM) % ad, Fixed Carbon (FC) % ad, Calorific Value (CV) % ad, Total Sulphur (TS) % ad, Relative Density (RD), Hardgrove Grindability Index (HGI), Crucible Swelling Number (CSN), and major element chemistry - phosphorus (P) and chlorine (CI). SRK was not given any QAQC data and details of procedures used between 2008 and 2012. In 2022, core samples were submitted to SGS IMME Mongolia for testing by proximate analysis, total sulphur, CSN, calorific value, relative density (RD), phosphorus and G caking index. The SGS IMME Mongolia laboratory has internal quality control system of inserting Certified Reference Materials (CRMs) and testing of pulp repeats. The results were reviewed by SRK and are considered acceptable. During the 2022 exploration program, external checks of SGS's analysed samples were conducted on 10 pulp sample duplicates by the GeoAnalytic Inc. laboratory in Ulaanbaatar. SRK has checked the performance of duplicates. Overall, the QAQC results were satisfactory and confirmed that the data were suitable for use in the Coal Resource estimate.
Verification of sampling and assaying	 The verification of significant intersections by either independent or alternative company personnel. The use of twinned holes. Documentation of primary data, data entry procedures, data verification, data storage (physical and electronic) protocols. Discuss any adjustment to assay data. 	 SRK has visually verified lithology by checking the core photograph and geophysical log and intersections in diamond cores and selected samples were taken for check analysis, as part of the Coal Resource estimation process. No twinned holes were drilled. Hard logging data were transferred to a set of standard MS Excel spreadsheets. Assay test data were provided to SRK as Excel spreadsheets, supplemented by laboratory test results certificates. No adjustments to the data were made.
Location of data points	 Accuracy and quality of surveys used to locate drillholes (collar and downhole surveys), trenches, mine workings and other locations used in Mineral Resource estimation. Specification of the grid system used. Quality and adequacy of topographic control. 	 The borehole collars from 2008 to 2022 were surveyed by total station. Only five borehole collar surveys were not conducted for the 2016 drilling. SRK was given the electronic survey data. The grid system used is UTM Zone 47 (WGS84). The survey is considered adequate for Coal Resource estimation purposes.
Data spacing and distribution	 Data spacing for reporting of Exploration Results. Whether the data spacing and distribution is sufficient to establish the degree of geological and grade continuity appropriate for the Mineral Resource and Ore Reserve estimation procedure(s) and classifications applied. Whether sample compositing has been applied. 	 In the 2008–2022 exploration campaign, the drillhole spacing ranged between 250 and 500 m, but was less than 150 m in the southwestern part. The modelled seams demonstrated sufficient continuity in geological continuity to support the applied Coal Resource classifications. Sub-seam or ply samples were composited in Minex on a length x density basis, where coal seam intervals consisted of more than one sample.
Orientation of data in relation to geological structure	 Whether the orientation of sampling achieves unbiased sampling of possible structures and the extent to which this is known, considering the deposit type. If the relationship between the drilling orientation and the orientation of key mineralised structures is 	 Most of holes drilled from 2008 to 2022 were drilled vertically. Six geotechnical holes in 2012 were drilled with collars inclined at 65°. For the 2016 and 2022 drilling programs, downhole deviation surveys were conducted on boreholes. Diamond core was used to obtain high quality samples and the diamond core was logged for lithological and structural attributes.



	considered to have introduced a sampling bias, this should be assessed and reported if material.	 The Ovoot Coking Coal Project is typified by strata elongated in a general northeast trend and coal seams, gently folded into an east-northeast–west-southwest trending syncline dipping at about 5°–12°; boreholes are drilled at 90° (vertical).
		 It is considered that the relationship between drilling orientation and coal seam dip did not introduce sampling bias and close to true thickness.
Sample security	The measures taken to ensure sample security.	• Coal samples designated as sufficient for testing in a laboratory were bagged in a heavy-duty plastic bag, labelled, sealed with plastic packaging tape and transported to the laboratory in Ulaanbaatar. Samples were stored on site until being collected for transport to the SGS laboratories in Ulaanbaatar.
Audits or reviews	 The results of any audits or reviews of sampling techniques and data. 	• A review and validation of the sampling techniques and data was carried out by SRK as part of the Coal Resource estimation. The database is considered of sufficient quality to carry out Coal Resource estimation. SRK reviewed all borehole data and Structure and Quality Points of Observation.

Section 2: Reporting of Exploration Results (Criteria listed in the preceding section also apply to this section.)

Criteria	Explanation	Commentary
Mineral tenement and land tenure status	 Type, reference name/number, location and ownership including agreements or material issues with third parties such as joint ventures, partnerships, overriding royalties, native title interests, historical sites, wilderness or national park and environmental settings. The security of the tenure held at the time of reporting along with any known impediments to obtaining a 	 Khurgatai Khairkhan (KK) LLC holds mining licence MV-017098 which covers the Ovoot Coking Coal Project. Khurgatai Khairkhan LLC is wholly owned by ASX-listed company, Aspire Mining Limited (Aspire). The licence covers an area of 5,144.04 ha, is valid until 10 August 2042, and is extendable twice by 20-year periods. The tenement is understood to be in good standing with no known impediment to future permitting for mining operations. SRK has not undertaken a legal review of the mining licence.
	licence to operate in the area.	
Exploration done by other parties	 Acknowledgment and appraisal of exploration by other parties. 	 The model was developed based on the exploration data from drilling programs undertaken by KK and Aspire in 2008– 2012. The data were reviewed by SRK and included or discarded from the Coal Resource estimation, as appropriate.
		The 2022 drilling program was implemented under SRK's supervision.
Geology	 Deposit type, geological setting and style of mineralisation. 	 The Jurassic coal-bearing sequence is composed of conglomerates, sandstones, siltstones and coal seams, gently folded into an east-northeast–west-southwest trending syncline at about 5°–10°. The Ovoot Coal Basin is a depression that is elongated in a general northeast trend. The depression has two troughs that are separated by a spur of basement high trending southeast. The southeastern limit of the depression is tectonic. The boundary of coal-bearing strata is a prominent normal fault trending to the northeast. Exploration data confirm that to the northeast the fault bifurcates into two main branches. The total thickness of coal-bearing strata is approximately 300–400 m, increasing from the southwest to the northeast. Coal occurs in two



		structurally and geometrically complex seam packages designated the Upper Seam (U seam code prefix) and Lower Seam (LO seam code prefix).
Drillhole information	 A summary of all information material to the understanding of the exploration results including a tabulation of the following information for all material drillholes: easting and northing of the drillhole collar elevation or RL (reduced level – elevation above sea level in metres) of the drillhole collar dip and azimuth of the hole downhole length and interception depth hole length. If the exclusion of this information is justified on the basis that the information is not Material and this exclusion does not detract from the understanding of the report, the Competent Person should clearly explain why this is the case. 	 Data gathered from three exploration drilling phases has been used in preparation of the Mineral Resource estimate: By third parties focused upon exploration of coal measures within the adjacent Mogoin Gol coal deposit, between 1968 and 1976. By Khurgatai Khairkhan LLC, a wholly owned subsidiary of Aspire, by third parties under the supervision of Aspire personnel, between 2008 and 2012. By Khurgatai Khairkhan LLC, by third parties under the supervision of SRK personnel, in 2022. Data from this drilling program was not previously available and was used to update the previous Mineral Resource estimate. Within the boundary of the current Ovoot mining license MV-017098, a total of 220 boreholes are drilled, for a cumulative depth of 46,220.55 m drilled. Within Sections 4.2 and 4.3 of the main body of the Ovoot Coking Coal Project Coal Resource Estimation – Competent Person's Report, the easting, northing, and elevation of the collars of the drillholes from these programs incorporated into this Mineral Resource estimate are tabled. The dip, azimuth, and hole length are also tabulated.
Data aggregation methods	 In reporting Exploration Results, weighting averaging techniques, maximum and/or minimum grade truncations (e.g. cutting of high grades) and cut-off grades are usually Material and should be stated. Where aggregate intercepts incorporate short lengths of high-grade results and longer lengths of low-grade results, the procedure used for such aggregation should be stated and some typical examples of such aggregations should be shown in detail. The assumptions used for any reporting of metal equivalent values should be clearly stated. 	 Raw coal quality samples were composited downhole on a length x RD basis. No grade capping of the sample analysis was undertaken. Coal composite samples were reconstituted at the laboratory according to seam intervals determined from borehole log and tested. Proximate analysis, GCV and TS were composited in Minex software from the original samples. Sample compositing parameters were set to 85% of the seam to be sampled. This was done to ensure that only seams represented by samples covering at least 85% of the seam thickness were used for the quality model. Not applicable to coal.
Relationship between mineralisation widths and intercept depths	 These relationships are particularly important in the reporting of Exploration Results. If the geometry of the mineralisation with respect to the drillhole angle is known, its nature should be reported. 	 The coal strata gently folded into an east-northeast–west- southwest trending syncline at about 5°–10° and almost all boreholes are vertical. Downhole lengths were close to true thickness and used for coal intervals used in Minex software.



	• If it is not known and only the downhole lengths are reported, there should be a clear statement to this effect (e.g. 'down hole length, true width not known').	
Diagrams	 Appropriate maps and sections (with scales) and tabulations of intercepts should be included for any significant discovery being reported. These should include, but not be limited to a plan view of drillhole collar locations and appropriate sectional views. 	 Appropriate geology and seam structure maps and sections were prepared for whole deposit area and are included in the Report.
Balanced reporting	Where comprehensive reporting of all Exploration Results is not practicable, representative reporting of both low and high grades and/or widths should be practiced to avoid misleading reporting of Exploration Results.	Comprehensive reporting was conducted on all coal seams.
Other substantive exploration data	 Other exploration data, if meaningful and material, should be reported including (but not limited to): geological observations; geophysical survey results; geochemical survey results; bulk samples – size and method of treatment; metallurgical test results; bulk density, groundwater, geotechnical and rock characteristics; potential deleterious or contaminating substances. 	 Additional exploration work completed by KK consists of the following: In 2008, Land Major LLC completed DDIP profiling of 7 lines with a total length of 17.9 line-kilometres The distance between points on the lines was 100 m. Ground-based gravimetric survey – AMO Discover LLC conducted a gravity survey on 1,702 measurement points with a grid 100 m by 200 m covering the licence area in September 2010. Seismic survey – In October 2010, Logantek Mongolia LLC undertook a seismic survey that consisted of 12 2D seismic survey lines totalling 53 km, and interpretation. An airborne magnetic survey at 1:25,000 scale was conducted by Geosan LLC in 2011. The magnetic survey used a Cessna Caravan 208B fixed-wing aircraft which flew at nominated 60–80 m terrain clearance for a total survey length of 11,364 line-kilometres. Geosan LLC processed the raw data and provided a Total Magnetic Intensity (TMI) and filtered First Vertical Derivative (1VD) of the Reduced to Pole (RTP) maps.
Further Work	 The nature and scale of planned further work (e.g. tests for lateral extensions or depth extensions or large-scale step-out drilling). Diagrams clearly highlighting the areas of possible extensions, including the main geological interpretations and future drilling areas, provided this information is not commercially sensitive. 	 SRK makes the following recommendations: Carry out Line of Oxidation (LOX) drilling to identify coking Coal Resource blocks in coal above the base of weathering. Carry out infill drilling in Indicated and Inferred Coal Resource areas to upgrade coal to the Measured and Indicated categories, which are allowed for conversion to Coal Reserves. Carry out geotechnical drilling to verify the northwest trending faults and slope stability of the box cut. Update the structural geology review of the deposit based on the geophysical data and up-to-date drilling data.



Section 3: Estimation and Reporting of Mineral Resources (Criteria listed in Section 1, and where relevant in Section 2, also apply to this section.)

Criteria	Explanation	Commentary
Database integrity	 Measures taken to ensure that data has not been corrupted by, for example, transcription or keying errors, between its initial collection and its use for Mineral Resource estimation purposes. 	 SRK reviewed all drillhole data. All coal seam picks were checked before being uploaded into Minex software and validated using Minex's in-built validation tools to prevent transcription errors. The Ovoot geological model and Coal Resource estimate were carried out using GEOVIA Minex software.
	 Data validation procedures used. 	 The uploaded database was validated using tools available in Minex to eliminate stratigraphy mismatches, negative seam and interburden thicknesses, and missing or duplicated intervals.
Site visits	 Comment on any site visits undertaken by the Competent Person and the outcome of those visits. If no site visits have been undertaken indicate why this is the case. 	 During the 2022 exploration program, Ganzorig Tuvshinbayar (SRK Senior Consultant) supervised at the Ovoot Project from 1 to 25 November 2022, including coordination of geological team, drilling, survey and geophysical logging contractors. SRK inspected the deposit area and reviewed the status of the Project and verified technical information from the exploration drilling and the adjacent Mogoin Gol open pit mine. Notes and photographs were taken and discussions with the on-site personnel were held.
Geological interpretation	 Confidence in (or conversely, the uncertainty of) the geological interpretation of the mineral deposit. Nature of the data used and of any assumptions made. The effect, if any, of alternative interpretations on Mineral Resource estimation. The use of geology in guiding and controlling Mineral Resource estimation. The factors affecting continuity both of grade and geology. 	 The Ovoot seam structure is geometrically and structurally complex (basement onlap, unconformities, faults, seams lensing in and out) at the southern and southeastern parts of the deposit. SRK used the Split/Merge method to manage the relationship between the main and subordinate seams and for interpolation and extrapolation of coal intervals missing in some boreholes. Three faults with a general northeast trend were interpretated at the southwestern part of the project area. Faults were introduced into the model as 'Fault NT' (i.e. no throw), which indicates discontinuities for which the throw of the fault has not been determined. The fault displacements are calculated by the software based on the seam grid elevations either side of the discontinuity. Borehole data were used for geology interpretation. Seam thickness gridding was limited to the limits of the borehole data and in all extrapolated and interpolated intervals above the borehole collar and below the final depth were set to zero in Minex. Three (DH238_C, DH211_C and DH241_C) additional artificial control boreholes (or 'dummy' holes) were introduced into the database to improve interpolation on the coal subcrop against the top of Jurassic (TUJU) surface at the northwestern part of the Ovoot coal deposit. Coal seams were correlated using cross sections and structure data. Frequent seam splitting and merging is affecting structure continuity.
Dimensions	• The extent and variability of the Mineral Resource expressed as length (along strike or otherwise), plan width, and depth below surface to the upper and lower limits of the Mineral Resource.	 Maps, cross sections and 3D models of the coal seams were constructed in Minex software and examples presented in the Report. The grids were generated over the whole Ovoot mining licence area, developed using Minex's multi-seam multi-variable gridding function with the following parameters: X_Origin: 414,480.875, Y_Origin: 5,462,448 X_Extent: 9,250, Y_Extent: 10,600 X_Mesh: 25.0, Y_Mesh: 25.0. The grids were limited by subcrop line and cut by the top of Jurassic (TUJU), top of basement (TUBA) surfaces in the



				depth and inferred faults at the at the southwestern part of the project area. In places where the coal seams are not developed, the values of the seam thickness grids were set to zero.	
Estimation and modelling techniques	•	The nature and appropriateness of the estimation technique(s) applied and key assumptions, including treatment of extreme grade values, domaining, interpolation parameters and maximum distance of extrapolation from data points. If a computer assisted estimation method was chosen, include a description of computer software and parameters used. The availability of check estimates,	•	The structural model for the seam roof, seam floor and seam thickness were developed as a Grid Seam Model (GSM) within the boundaries of Ovoot mining licence MV-017098. The structural GSM was developed using drilling data, the topographic surface, the top of Jurassic data and fault interpretation. In Minex, parameters and setting of gridding procedure are mesh size 25×25 m, data boundary 200 m, scan distance of 10,000 m. The grids are limited by the top of Jurassic (TUJU) at the top, top of basement (TUBA) surfaces in the depth and inferred faults at the at the southwestern part of the project area. The coal quality model was built using the same grid parameters as the structure model.	
		previous estimates and/or mine production records and whether the Mineral Resource Estimate takes appropriate account of such data.		Average coal quality for seams with less than three samples was determined as an arithmetic average of the available samples. Sample compositing parameters were set to 85% of the seam to be sampled.	
	•	The assumptions made regarding recovery of by-products. Estimation of deleterious elements or	•	Comparisons were made with previous estimates and differences. The previous Coal Resource estimate as at December 2013 was prepared by Xstract in 2013. The main differences between the estimates are due to:	
		other non-grade variables of economic significance (e.g. sulphur for acid mine drainage characterisation).		 A revised correlation by SRK of the deposit coal seams which eliminates phantom coal from the OVB Seam. The revised coal seam correlation has considered signatures observed in geophysical logs as well as coal 	
	•	In the case of block model interpolation, the block size in relation to the average sample spacing and the search employed.		 quality features. Application of cut-off parameters for seam thickness and raw ash – SRK applied a minimum thickness of 0.3 m and maximum ash (ad) of 45%. Xstract did not apply applied a minimum thickness of 0.3 	
	•	Any assumptions behind modelling of selective mining units. Any assumptions about correlation between variables. Description of how the geological		 any coal quality cut-offs. Application by SRK of more conservative Coal Resource classification criteria, with consideration given to the apparent complexity of seam structure and geometries in the deposit, and removal of isolated 'spotted dog' areas of Measured Coal Resources. 	
	•	interpretation was used to control the resource estimates. Discussion of basis for using or not		No assumptions were made regarding the recovery of by- products.	
	•	 using grade cutting or capping. The process of validation, the checking process used, the comparison of model data to drillhole data, and use of reconciliation data if available. 	•	The deleterious elements in Ovoot coal include phosphorus (P), chlorine (Cl) and sulphur (S) in the form of sulphate, organic and pyritic sulphur.	
				 A total of 928 coal samples were analysed for total sulphur. Total sulphur is variable in each of the mineable seams. The Lower seam package has an average 1.1% sulphur (ad). The Upper seam package exhibits an average 1.3% total sulphur (ad). 	
				 Forms of sulphur (sulphate, organic and pyritic sulphur) were tested on 135 raw composite samples. The data indicate that organic sulphur is the prevailing form, followed by pyritic sulphur. 	
				 SRK opines that while pyritic sulphur could be removed during washing process, the organic sulphur would be rather concentrated in the clean coal and coal washing would therefore have negligible impact on sulphur content. 	
				 SRK noted that the P content in raw coal is generally high and in places and exceeds the level accepted by coking plants and the coal would therefore require 	



Moisture	 Whether the tonnages are estimated 	 blending with low P coal. However, P content in washed coal samples produced as consistently been at more reasonably and mostly acceptable levels. Chlorine content is low. The Minex mesh size 25 x 25 m. Borehole spacing is 100–250 x 250–500 m for the Ovoot Project. Extrapolation and interpolation were made by Minex software's proprietary Growth method. Structure and raw coal quality models were visually checked in cross sections and contour plan views. SRK estimated in-situ RD using Preston-Sanders equation
	on a dry basis or with natural moisture, and the method of determination of the moisture content.	for determination of in-situ RD from RD air dried. The coal relative density (RD) was determined based on 891 samples. IRD grids were modelled and introduced to the coal quality model. In-situ moisture was assumed at 2.9%. Average in- situ RD was 1.43 g/cm3.
Cut-off parameters	 The basis of the adopted cut-off grade(s) or quality parameters applied. 	 The minimum coal seam thickness used for reporting Coal Resources is 0.3 m. The maximum raw ash value is ≤45% (ad).
Mining factors or assumptions	 Assumptions made regarding possible mining methods, minimum mining dimensions and internal (or, if applicable, external) mining dilution. It is always necessary as part of the process of determining reasonable prospects for eventual economic extraction to consider potential mining methods, but the assumptions made regarding mining methods and parameters when estimating Mineral Resources may not always be rigorous. Where this is the case, this should be reported with an explanation of the basis of the mining assumptions made. 	 Open pit is the most likely mining method. Coal above 350 m depth is amenable to open pit mining methods. Coal below 350 m depth is considered suitable for underground mining.
Metallurgical factors or assumptions	• The basis for assumptions or predictions regarding metallurgical amenability. It is always necessary as part of the process of determining reasonable prospects for eventual economic extraction to consider potential metallurgical methods, but the assumptions regarding metallurgical treatment processes and parameters made when reporting Mineral Resources may not always be rigorous. Where this is the case, this should be reported with an explanation of the basis of the metallurgical assumptions made.	Coal washability tests indicate that Ovoot coal is suitable for a coking coal product.
Environmental factors or assumptions	 Assumptions made regarding possible waste and process residue disposal options. It is always necessary as part of the process of determining reasonable prospects for eventual economic extraction to consider the potential environmental impacts of the mining and processing operation. While at this stage the determination of potential environmental impacts, particularly 	 The overburden removed from the box cut can be disposed of to an external waste dump. After depletion of coal from the box cut, overburden from the open pit extension would be backfilled on the internal waste dump.



	for a greenfields project, may not always be well advanced, the status of early consideration of these potential environmental impacts should be reported. Where these aspects have not been considered this should be reported with an explanation of the environmental assumptions made.	
Bulk density	assumed, the basis for the	Seam thickness and in-situ RD grids were used to estimate coal tonnages. SRK estimated in-situ RD, as derived from the Preston-Sanders (2003) equation using an assumed in-situ moisture of 2.9%.
Classification	 The basis for the classification of the Mineral Resources into varying confidence categories. Whether appropriate account has been taken of all relevant factors (i.e. relative confidence in tonnage/grade estimations, reliability of input data, confidence in continuity of geology and metal values, quality, quantity and distribution of the data). Whether the result appropriately reflects the Competent Person's view of the deposit. 	 The Ovoot Coal Resource was classified in the Measured, Indicated and Inferred categories based on the density and distribution of the Points of Observation, in conjunction with the geological complexity and confidence in coal seam correlation and continuity of seam structure and quality. Measured Resource category is assigned to areas where structure continuity is demonstrated in high confidence and the Structure Point of Observation maximum spacing is 500 m. The Measured Coal Resource is not extrapolated beyond Points of Observation. Indicated Coal Resource boundary is assigned to an area where seam structure interpretation is well defined and drillhole spacing is between 500 m and 1,000 m. Inferred Coal Resource boundary is assigned to areas with lower confidence data. A 50 m buffer zone along the southern faults was also assigned to the Inferred category. In addition, the Coal Resource between the base of weathering (BHWE) and the top of Jurassic (TUJU) surface is classified as Inferred due to the uncertainty associated with the coal qualities above the base of weathering – in particular, moisture air dried and CSN show higher variability in zones between the BHWE and TUJU surface. SRK observed areas where coal retained coking properties, although deterioration of coal quality is evident with increasing weathering intensity.
Audits or reviews	The results of any audits or reviews of Mineral Resource estimates.	SRK has completed internal audits, which verified the technical inputs, methodology, parameters and results of the Coal Resource estimate.
Discussion of relative accuracy /confidence	Where appropriate, a statement of the relative accuracy and confidence level in the Mineral Resource Estimate using an approach or procedure deemed appropriate by	The relative accuracy of the Coal Resource estimate is reflected in the reporting of the Coal Resource as per the guidelines of the JORC Code (2012).



the Competent Person. For example, the application of statistical or geostatistical procedures to quantify the relative accuracy of the resource within stated confidence limits, or, if such an approach is not deemed appropriate, a qualitative discussion of the factors that could affect the relative accuracy and confidence of the estimate.

- The statement should specify whether it relates to global or local estimates, and, if local, state the relevant tonnages, which should be relevant to technical and economic evaluation. Documentation should include assumptions made and the procedures used.
- These statements of relative accuracy and confidence of the estimate should be compared with production data, where available.

- The statement relates to global estimates of coal tonnes and quality.
- No production data are available for comparison as the Project has not been developed to a mining stage.

Section 4: Estimation and Reporting of Ore Reserves

(Criteria listed in Section 1, and where relevant in Sections 2 and 3, also apply to this section.)

Criteria	Explanation	Commentary			
Mineral Resource estimate for conversion to Ore Reserves	 Description of the Mineral Resource estimate used as a basis for the conversion to an Ore Reserve. Clear statement as to whether the Mineral Resources are reported additional to, or inclusive of, the Ore Reserves. 	 A Coal Resource Estimate ("CRE") report entitled "Ovoot Coking Coal Project - JORC Code Report (SRK Project number SMN110)" was completed by SRK Consulting MGL LLC dated 31 October 2024 prepared for Khurgatai Khairkhan LLC, a wholly owned subsidiary of Aspire. Reported Mineral Resource is inclusive of potential Coal Reserve material. 			
Site visits	 Comment on any site visits undertaken by the Competent Person and the outcome of those visits. 	The last site visit was undertaken by Mr. Ganzorig Tuvshinbayar between 10-12 November 2024, on behalf of the Mr. Petr Osvald, Competent Person for Coal Reserve Reporting			
	 If no site visits have been undertaken indicate why this is the case. 	 Site visit was aimed at inspection of proposed open pit, waste dump, CHPP site, proposed infrastructure sites including road and coal transloading station. 			
Study status	The type and level of study undertaken to enable Mineral	 Pre-Feasibility Studies were previously prepared in relation to the Ovoot Coking Coal Project: 			
	Resources to be converted to Ore Reserves.The Code requires that a study to at	 An initial PFS by Xstract (2012) focused on large scale mine development supported by rail infrastructure connection to site; and 			
	least Pre-Feasibility Study level has been undertaken to convert Mineral Resources to Ore Reserves. Such studies will have been carried out	 A revised PFS by FMS LLC (2019) focused on smaller scale mine development supported by special purpose (private) road connection to rail infrastructure. 			
	and will have determined a mine plan that is technically achievable and economically viable, and that material Modifying Factors have been considered.	• The Coal Reserve Report is based upon further evolution of concepts considered within these previously prepared Pre- Feasibility Studies, but supported by standalone updates to operational plans and supporting infrastructure estimated by third-parties. The main supporting studies include:			
		 Front End Engineering Design (FEED) study completed by Sedgman Pty Ltd on construction and operation of a Coal Handling and Preparation Plant 			



		(CHPP) onsite within the Ovoot mining license in
		Tsetserleg soum, Khuvsgul aimag.
		 FEED study and subsequent Basic Engineering Design (BED) study revision completed by O2 Mining Limited (O2) on process and non-process infrastructure excluding trackwork to facilitate transloading of coal from road trucks to rail wagons at the Erdenet Rail Terminal (ERT) planned to be constructed adjacent to the Erdenet – Salkhit rail line in Jargalant soum, Orkhon aimag.
		 Approved Statutory Technical and Economic Feasibility Study prepared by Start Alliance LLC on trackwork required to enable rail access to the planned ERT coal transloading facility.
		 Numerous studies completed on paved road construction and operation in relation to new and improved road infrastructure proposed to be developed under Private Public Partnership, including:
		 Approved Statutory Feasibility Study prepared by ICT Sain Consulting LLC;
		 Approved Statutory Detailed Design prepared by ICT Sain Consulting LLC; and
		 Commercial Feasibility Study prepared by Gobi Infrastructure Partners LLC.
		 BED study completed by O2 on Transportation Hub and Rest Stop infrastructure intended to support efficient and cost effective truck transportation of washed product coal from the Ovoot Coal Mine to the Erdenet Rail Terminal.
		 Detailed Haulage Simulation and Analysis Report prepared by Smedley's Engineer's Pty Ltd prepared to provide input into road design parameters and establish confident in tractor-trailer capability, cycle times and fuel consumption across the planned truck haulage route.
		 Logistics Study prepared by Sun Shine Peak LLC examining the possibilities, current conditions and price tariffs for exporting coal from the ERT to multiple points of import into China.
		 Study prepared by SGS-CSTC Standards Technical Services (Tianjin) Co., Ltd providing independent assessment of Ovoot washed coal product classification and value in use.
		 Study prepared by Fenwei Digital Information Technology Co., Ltd assessing the Ovoot coal quality and analysing its Target Markets in China.
Cut-off parameters	The basis of the cut-off grade(s) or quality parameters applied.	• The minimum coal seam thickness used for reporting Coal Reserves is 0.3 m, as is commonly achievable in coal mining operations around the world and in Mongolia.
		• The minimum separable interburden thickness able to be separated was 0.2 m, less than the assumption of 0.3 m included in the previous Coal Reserve estimate on basis that smaller, more selective mining equipment was included for in the equipment schedule. This is commonly achievable in coal mining operations around the work and in Mongolia.



 Mining factors or a reported in the Pre-Feasibility or Feasibility Study to convert the Mineral Resource to an Ore Reserve, (i.e. either by application of appropriate factors by optimisation or by preliminary or detailed design). The choice, nature and appropriate factors by optimisation appropriate including associated design issues such as pre-strip, access, etc. The assumptions made regarding geotechnical parameters (eg pit slopes, stope sizzs, etc.), grade control and pre-production drilling. The maining dilution factors used. The mining dilution factors used. The mining dilution factors used. The manner in which Inferred Mineral Resource are utilised in mining studies and the sensitivity of the sulcome to the inclusion. The infrastructure requirements of the selected mining methods. The assumptions made to provide the southwest part of the mining istudies and the sensitivity of the soutcome to their inclusion. The manner in which Inferred Mineral Resources are utilised in mining studies and the sensitivity of the solucome to their inclusion. The infrastructure requirements of the selected mining methods. The assemptions made and Mineral Resources are utilised in mining studies and the sensitivity of the solucome to their inclusion. The manner in which Inferred Mineral Resources are utilised in mining studies and the sensitivity of the selected mining methods. The assemptions made and Mineral Resources are utilised in mining studies and the sensitivity of the selected mining methods. The manner in which Inferred Mineral Resources are utilised in mining studies and the sensitivity of the selected mining methods. The manner in which Inferred Mineral Resources are utilised in mining inclusion shells and combined considering the ramp development and mining technology. Five main Phases were proposed. Mining Cost model and combine deconsidering the ramp developme			 In situ raw ash cut-off of 45% (ad) was applied in the Resource Model such that any coaliferous material with higher ash content would be considered as overburden.
 Inclusion of interburden ≤ 0.2 m thickness. Total dilution was approximately 5.0%. Mining Loss was estimated by considering: 0.30 m loss when coal seam thickness < 0.3 m. 0.05 m loss from both seam roof and floor when coal seam thickness ≥ 0.3 m. Total loss was approximately 3.2%. Minimum mining width of 30 m was considered on basis of smaller production equipment scheduled. The minimum mining thickness of 0.3 m was considered on basis of smaller production equipment scheduled capable of 	or	 as reported in the Pre-Feasibility or Feasibility Study to convert the Mineral Resource to an Ore Reserve (i.e. either by application of appropriate factors by optimisation or by preliminary or detailed design). The choice, nature and appropriateness of the selected mining method(s) and other mining parameters including associated design issues such as pre-strip, access, etc. The assumptions made regarding geotechnical parameters (eg pit slopes, stope sizes, etc), grade control and pre-production drilling. The major assumptions made and Mineral Resource model used for pit and stope optimisation (if appropriate). The mining dilution factors used. The mining recovery factors used. Any minimum mining widths used. The manner in which Inferred Mineral Resources are utilised in mining studies and the sensitivity of the outcome to their inclusion. The infrastructure requirements of 	 Resource Model such that any coaliferous material with higher ash content would be considered as overburden. The Coal Reserve estimate is based on a conventional open pit mining operation using drilling and blasting (free dig for top layer), and large hydraulic excavators loading into off-highway trucks. The open pit mining is planned to access coal via ramps after about 10 months pre-stripping. The open pit optimisation, input parameters used for the optimisation were: Mining Cost: Free Dig (12m below top surface) 2.5 \$/bcm Low FF (Jurasaci Layer) 2.55 \$/bcm Low FF (Queternary layer) 2.55 \$/bcm Low FF (Queternary layer) 3.0 \$/bcm Normal FF (Jurasaci Layer) 3.0 \$/bcm Processing recovery 100 \$/rt (excluded Coal Logistic) Processing recovery formula Processing recovery formula Processing recovery formula Processing recovery formula Processing cost O treed \$/t Costing cost: Final pit, Revenue Factor = 1.000 Starter pit, Revenue Factor = 0.255 Phase Design The design was guided by the pit optimisation shells and practically modified. South Fault was excluded to the LOM pit design. The Phase sequences was principally based on the optimisation shells and combined considering the ramp development and mining technology. Five main Phases were proposed. Mining Dilution was seproximately 5.0%. Mining Loss was estimated by considering: 0.30 m loss when coal seam thickness < 0.3 m. 0.05 m loss from both seam roof and floor when coal seam thickness ≥ 0.3 m. 0.05 m loss from both seam roof and floor when coal seam thickness ≥ 0.3 m. The allow was considered on basis of smaller production equipment scheduled.



		Inferred Coal Resource utilization:
		 The total Coal Resource model, including Measured, Indicated and Inferred categories, was converted to a Coal Resource model through application of coal losses, dilution, minimum seam thickness and maximum interburden thickness.
		 The total Coal Reserve model was used as basis for performing pit optimisations, and the ultimate pit shell determined included coal that had been derived from Measured, Indicated and Inferred Resource categories.
		 Coal in the Coal Reserve model derived from Inferred Resources cannot be converted into Proved or Probable Coal Reserves, but can and was included in the LOM schedule.
		 Sensitivity analysis performed on the pit optimisation determined when Inferred Resource was included, the total coal tonnes within the ultimate pit shell increased by approximately 7%, which was not considered to be material.
		 Evaluation of the impact that coal from Inferred Resource areas included in the LOM schedules also indicates that it does not have a material impact on the forecast NPV:
		 Coking coal from Inferred Resource areas is scheduled from against the main fault containing the pit to the south. To not mine this coal would reduce overall stripping ratio, reduction in overall tonnage would barely impact NPV given the impact of the compounding discount factor at the end of the schedule.
		 Thermal coal from Inferred Resource areas is a low value product with minimal associated revenue. Most thermal coal in the schedule is not encountered until late in the forecast mine life, and the forecast revenue from it is also thus strongly affected by the compounding discount factor.
		Site infrastructure:
		 The site will require conventional infrastructure, including water boreholes, accommodation camp, office, equipment fleet workshops, fuel and lubrication storage, magazine, stockpiles, Coal handling and preparation plant, roads, transportation facility which were reviewed and describe below in the "Infrastructure" sections.
Metallurgical factors or assumptions	 The metallurgical process proposed and the appropriateness of that process to the style of mineralisation. Whether the metallurgical process is well-tested technology or novel in nature. 	 The Coal Reserve is based on a processing plant (aka washplant) with dense media cyclone treatment of the coarse coal, and reflux classifier treatment of the fine coal. Such a washplant is typically employed in the beneficiation of coking coals world-wide. There are currently at least three other coal mines in Mongolia producing washed coking coal.
	The nature, amount and representativeness of metallurgical	 All aspects of the flowsheet are well tested world-wide, and it contains no novelty.
	 test work undertaken, the nature of the metallurgical domaining applied and the corresponding metallurgical recovery factors applied. Any assumptions or allowances made for deleterious elements. 	 Extensive sizing, float-sink test and coal quality testwork has been completed over the various exploration stages. The test work for the larger diameter cores includes pre- treatment using procedures based on the Australian Standards for bore core treatment including drop shatter,



	 The existence of any bulk sample or pilot scale test work and the degree to which such samples are considered representative of the orebody as a whole. For minerals that are defined by a specification, has the ore reserve estimation been based on the appropriate mineralogy to meet the specifications? 	 dry tumbling and wet tumbling, followed by comprehensive float/sink analysis over a range of particle sizes. The data set produced by this testwork is suitable for both plant design purposes and for computer simulation of expected plant performance. The industry standard LIMN Flowsheet software was used to calculate the CHPP yield for each LD borecore. It is common for a large proportion of exploration data to have no relevance (e.g. rotary chip samples), or very limited accuracy (e.g. slimcores) in predicting CPP yield. It is therefore customary to develop regressions from the most reliable LD borecore data and to apply those regressions to the rest of the exploration data, so that the accuracy of the marketable reserves can be maximized (N.B. and yield 'hotspots' minimized). The regression uses raw ash to predict processing plant yield and was applied to the current mine plan blocks and the Datamine and financial models updated. Sedgman updated the yield-raw ash regression in 2024 based on work carried out in their 2012 Pre-feasibility Study. The LIMN simulations were updated in 2024 to include all available drill core data. Target product ashes in 0.5% (ad) increments between 7.0% ash (ad) primary product was selected and has been applied to all raw hard coking coal scheduled as mined and fed to the CHPP. Working sections with a raw ash (and therefore product ash) less than the product target were removed from the regression. There was very little difference between the resulting regressions before / after filtering. The air-dried yield is calculated and the air-dried product tonnes are converted to an assumed 10.0% as received product moisture and 27.2% as received total reject moisture. The yield is inclusive of dilution. No allowances were required for deleterious elements The bulk samples collected from 2011-2022 are considered to be representative of the resource.
Environmental	• The status of studies of potential environmental impacts of the mining and processing operation. Details of waste rock characterisation and the consideration of potential sites, status of design options considered and, where applicable, the status of approvals for process residue storage and waste dumps should be reported.	 The baseline studies for the project components either have been completed or under the progress (for infrastructure). Environmental impact assessments (EIA) according to national (Mongolian) standards have been completed and approved by regulator for the key Project component including mine site and CHPP. There is no international EIA has been developed. The waste rock characterization has not been completed yet and supposed to be part of the additional studies. At the same time SRK does not expect major risks to be identified due to the geochemistry of the waste rock.
Infrastructure	• The existence of appropriate infrastructure: availability of land for plant development, power, water, transportation (particularly for bulk commodities), labour, accommodation; or the ease with which the infrastructure can be provided or accessed.	 The site and logistics infrastructure components of the project are significant and comprise site support infrastructure, power supply, and water supply at the Ovoot Coal Mine to facilitate mining and coal washing and the construction and operation of logistics infrastructure for transport of coal to the point of sale, which is assumed to be the Mongolia-China border. The Coal Reserve is based on the following coal export logistics system:



- 600km of road haulage using on-highway trucks on national roads to a rail-head located 15km east of the town of Erdenet.
- Storage and train loading at an owner operated facility termed the "ERT" which is situated on the Erdenet branch line of the Trans-Mongolian Railway.
- Tariff will be paid for 1,115km of rail haulage on the Trans-Mongolian Railway by Ulaanbaatar Tumur Zam (UBTZ) to Erlian station in China, on the Chinese side of the Mongolia-China border at the Zamyn-Uud/Erlian border port.
- The following components of the system are being constructed / purchased and operated by Aspire:
 - Site infrastructure, bulk power infrastructure, water supply.
 - Truck fleet for transport of washed coal on national roads.
 - En-route facilities to support the trucking operations, namely the Transportation Hub planned to accommodate drivers, maintainers and support personnel, and complete maintenance and refuelling activities.
 - The rail loading facility at Erdenet.
- Road infrastructure & Public Private Partnership ("PPP"):
 - The Project requires construction of 190 km of national road between the project site and the town of Murun, construction of two bypasses (3.7 km and 36.0 km) along the existing road between Murun and the ERT, and various upgrades of the along other sections of the road optimize the road for coal trucking and other road users.
 - Aspire proposes, and the Coal Reserve estimate assumes, the construction of the road is undertaken by a PPP, where the PPP provides investment, construction and operation and Aspire is charged a per-tonne toll for using the road.
 - The toll paid by Ovoot Mine is considered the cornerstone of the PPP investment.
 - Mongolia is actively encouraging PPP investment into national infrastructure.
 - Aspire has undertaken detailed design of the road with tender costing by an in-country infrastructure engineer.
 - o The status of negotiations are as follows:
 - Written confirmation has been received from the Ministry of Economy and Development (MED) that the project was determined "suitable" for partnership implementation at the stage of preliminary evaluation stipulated in the Law on Public-Private-Partnerships.
 - A project team within the MED is now preparing to conduct a full analysis, as stipulated in Article 20 of the Law on Public-Private-Partnerships. The full analysis will include analysis of the project's value for money, preliminary and detailed feasibility study, social and environmental impact analysis, project risk analysis, conclusions that identify project risks and mitigation measures, type of partnership for project implementation, type of contract, the duration of the project, and the type



of government support required for the project, and based on these studies a conclusion will be made by the tam as to whether it is suitable for partnership implementation.

- Findings made during the full analysis stage will be reviewed by the Central State Administration Organization in charge of Partnership and the Central State Administration Organization in charge of Finance and Budget. If the project is determined to be "unsuitable" for partnership implementation by the full analysis of the project stipulated by the law, the project will be returned to the project initiator.
- SRK proposed a 20% contingency adjustment to the estimated toll to allow for unforeseen increases in capital cost of PPP negotiations, which was incorporated into the cost model.
- The haulage operation has been studied to feasibility study level including simulation modelling to select the tractor deemed most appropriate and estimate key input assumptions such as average fuel economy. The profile of the proposed new road with a maximum gradient of 5% was used as a basis for the logistics modelling. It is important to note that the Coal Reserve estimate is based upon Aspire "owner operating" a new fleet of Tier-1 brand trucks and trailers to ensure an efficient, safe and well managed haulage operation. The operation will be conducted on a 24/7 basis and will be centred around a Transportation Hub ("TH") at a half-way point where driver change over, refuelling and truck maintenance will be carried out.
- A report commissioned by Aspire to investigate the rail logistics options presents a detailed picture of the current situation.
 - A specific option associated to Zamyn-Uud/Erlian Station with the lowest overall estimated tariff is assumed in the Reserve.
 - However, there are multiple alternative options with the impact of selecting an alternative increasing the rail logistics costs by +25-50%.
 - A 20% contingency adjustment to the model was made to allow for unforeseen operational inefficiencies.
- Power demand is relatively low (circa 5 MW average load) and there are multiple power supply options at the site; grid, off-grid, and hybrid.
 - The Coal Reserve is based on the reasonable prospect of connecting to the national grid, which has recently been improved in the area with a new 110 kV overhead powerline and imminent commissioning of a new 24 MW coal fired power station connected to this.
 - Mongolia continues to invest in its power infrastructure and further supply capacity related to this line is understood to be planned or under construction.
 - Ovoot would connect to either of the 35 kV or 110 kV overhead powerlines crossing the mining license via a new substation.
 - Investigations have been undertaken although further work is required to bring this aspect to a Pre-feasibility Study level.
 - As the CHPP ramps up over the five-year period, annual utilization increasing from 25% to 80% over this

			period giving Aspire time to work with the utility to ensure grid capacity and reliability without impacting annual production targets. Diesel generator plant is included to cover site services in the event of an outage.
			 Aspire has used the readily documented current grid tariffs; there is an on-going debate within Mongolia around the current level of subsidies applied to grid tariffs and a risk they may rise in the coming years as the subsidies are reduced.
		•	Adequacy of water resources and supply: the available water sources are sufficient to meet the processing needs. A raw water dam will be constructed which shall be supplied from the surface run-off and later from in-pit dewatering.
		•	Aspire has yet to consolidate the various technical studies into a multidisciplinary document. Until this is done, there is a risk of scope gaps at the interface between each project component. A full technical due diligence is required at the next stage and technical report presenting the entire scope of the project. The site infrastructure to support the CHPP and mining operation (e.g. layout, internal roads, buildings, site wide services) requires additional study work to increase the level of design to that achieved for ERT and Transportation Hub; however, there is adequate time to undertake this work in the schedule and estimated costs appear reasonable.
		•	Key assumptions critical to the coal reserve and requiring management by Aspire to ensure they proceed as envisaged are:
			 The formation and agreement of the PPP;
			 Developing relationship with UBTZ to ensure sufficient capacity on the rail system as the project ramps up from the initial production rates; and
			 Working with the power utility to ensure capacity and reliability of supply.
		•	Regarding construction schedule, the critical path item is the agreement of the PPP and commencement of construction on the 190 km section of road, and Coal Reserve is based on construction commencing by Q2 2025.
•	The derivation of, or assumptions made, regarding projected capital costs in the study.	•	The capital costs for mining, processing, logistics and infrastructure have been estimated to a minimum of a Pre- Feasibility level;
•	The methodology used to estimate operating costs.		 Detailed listed plant and equipment and life cycle replacement scheduling have been applied with capital item cost estimates from vendors
•	Allowances made for the content of deleterious elements.		o road construction has reached a detailed level and is
•	The source of exchange rates used in the study.		 ready for construction phase tendering At the Ovoot site further design work is needed for
•	Derivation of transportation charges.		capital costs for support infrastructure to achieve a Class IV estimate level and there's adequate time for
•	The basis for forecasting or source of treatment and refining charges, penalties for failure to meet specification, etc.	•	this in the H1 of 2025. Operating cost for mining, processing, infrastructure and logistics are from first principles using results of specific studies authored by in country or external consultants.
•	The allowances made for royalties payable, both Government and		 Detailed materials usage and scheduling applied to determine annual operating costs
	private.		

 Detailed labour rates and scheduling applied to determine annual labour cost

Costs



		 Transportation charges: Using the simulation modelling and TH and ERT studies, and with the assistance of in-country consultants, Aspire has estimated from first principles the fixed and variable components of the operating costs for trucking and operation of the support hubs. The road toll is developed from estimated construction and maintenance costs and assumptions around the investment environment and anticipated profits for a future PPP. Various contingencies have been applied across capital and operating costs up to 20% in same cases to account for uncertainty in cost estimates Where costs are derived in local currencies an exchange rate as at 20 October 2024 obtained from the Central Bank of Mongolia (BoM) is applied to convert to USD. Taxes, coal royalties, VAT and fees such as pay roll, vehicle usage, road usage, water usage, air pollution and others are all applied.
Revenue factors	 The derivation of, or assumptions made regarding revenue factors including head grade, metal or commodity price(s) exchange rates, transportation and treatment charges, penalties, net smelter returns, etc. The derivation of assumptions made of metal or commodity price(s), for the principal metals, minerals and co-products. 	 A real terms coking coal price of USD230/t DAP (delivered duty paid) has been used to calculate the annual revenue for the sale of approximately 5Mt per annum at the sustaining level production from year 8 (2032). Coal is delivered for export at the port of Erlian, on the border between Mongolia and China. Pricing is based on a market study by Fenwei Digital Information Technology Co., Ltd. The price is adjusted relative to variation in qualities against coals with index prices in target market regions. In addition, the price is adjusted on basis of netting back transportation costs from the port of import into China to equal sales term and location of the index sales price referenced. A small amount (less than 4%) of coal is modelled as sold to a local power station for USD 14.73/t FOT (free on truck) at the mine gate which is equal to the current market rate for
Market assessment	 The demand, supply and stock situation for the particular commodity, consumption trends and factors likely to affect supply and demand into the future. A customer and competitor analysis along with the identification of likely market windows for the product. Price and volume forecasts and the basis for these forecasts. For industrial minerals the customer specification, testing and acceptance requirements prior to a supply contract. 	 same quality coal supplied from the neighbouring Mogoin Gol coal mine. Aspire has conducted both internal and external market assessments and advised on the appropriate discounts to benchmark pricing for the Ovoot product specification. Analysis of supply and demand is a primary consideration of coal price forecasts. Markets exist for the coal products produced by the project. In 2023, SGS-CSTC Standards Technical Services (Tianjin) Co., Ltd completed a Coal Classification and Value in Use Assessment. In 2024, Fenwei Digital Information Technology Co., Ltd. completed a Coal Quality Evaluation and Analysis of Its Target Markets in China.
Economic	 The inputs to the economic analysis to produce the net present value (NPV) in the study, the source and confidence of these economic inputs including estimated inflation, discount rate, etc. NPV ranges and sensitivity to variations in the significant assumptions and inputs. 	 A very detailed first principals cost model feeds into a DCF to derive an NPV of almost USD 1.6 billion. The model starts in January 2025 with a 33-year period ending in November 2057. Cost modelling assumptions have been provided by various consultants, vendors and service providers providing a high level of confidence. The model is in real terms, no inflation applied. Real exchange rates as at 20 October 2024 obtained from the



Social	 The status of agreements with key stakeholders and matters leading to 	 Central Bank of Mongolia (BoM) are used to convert different underlying currencies into USD. The cash flow analysis is in USD. A 10% real discount rate is applied to the determine NPV. Broad sensitivity analysis was performed at a high level, assessing the impact of fluctuation of Revenue, Operating Costs and Capital Costs by up to ± 20%, separately. Results from this sensitivity analysis indicate that the forecast NPV10 is most susceptible in order of magnitude to decrease in Revenue (i.e. reduced selling prices), increase in Operating Costs and increase in Capital Costs. The company understands the Project's wider stakeholders and undertakes regular stakeholder engagement with local
	social licence to operate.	 ormunities, suppliers, local authorities and regulators. No risks have been identified which could negatively affect the company's social license to operate. Over many years the company has supported several community support programs focused on environmental, health, educational and business empowerment.
Other	 To the extent relevant, the impact of the following on the project and/or on the estimation and classification of the Ore Reserves: Any identified material naturally occurring risks. The status of material legal agreements and marketing arrangements. The status of governmental agreements and approvals critical to the viability of the project, such as mineral tenement status, and government and statutory approvals. There must be reasonable grounds to expect that all necessary Government approvals will be received within the timeframes anticipated in the Pre-Feasibility or Feasibility study. Highlight and discuss the materiality of any unresolved matter that is dependent on a third party on which extraction of the reserve is contingent. 	 The environmental permitting process is under control and the primary documents (baseline studies reports and impact assessment reports) prepared according to the national permitting requirements have been completed and submitted for approval. Although not all permits have been received, the permitting process is under robust management with the outstanding permits application process is in progress. With the baseline studies outstanding for some components of the project there is a risk that these studies may identify potential limitations for the project components development. However, such finding can be managed with additional mitigation measures and not considered as potential fatal flows for the project.
Classification	 The basis for the classification of the Ore Reserves into varying confidence categories. Whether the result appropriately reflects the Competent Person's view of the deposit. The proportion of Probable Ore Reserves that have been derived from Measured Mineral Resources (if any). 	 Proved Reserve category is assigned to coal scheduled to be mined from where Measured Resource categorisation has been applied. Probable Reserve category is assigned to coal scheduled to be mined from where Indicated Resource categorisation has been applied. No categorisation is assigned to coal scheduled to be mined from where Inferred Resource categorisation has been applied, or no Resource categorisation has been applied.
Audits or reviews	The results of any audits or reviews of Ore Reserve estimates.	 Internal Review and audits of methodology, input data and definition of Modifying Factors applied in Coal Reserve estimate were conducted by SRK



Discussion of relative accuracy/ confidence

Where appropriate a statement of the relative accuracy and confidence level in the Ore Reserve estimate using an approach or procedure deemed appropriate by the Competent Person. For example, the application of statistical or geostatistical procedures to quantify the relative accuracy of the reserve within stated confidence limits, or, if such an approach is not deemed appropriate, a qualitative discussion of the factors which could affect the relative accuracy and confidence of the estimate.

- The statement should specify whether it relates to global or local estimates, and, if local, state the relevant tonnages, which should be relevant to technical and economic evaluation. Documentation should include assumptions made and the procedures used.
- Accuracy and confidence discussions should extend to specific discussions of any applied Modifying Factors that may have a material impact on Ore Reserve viability, or for which there are remaining areas of uncertainty at the current study stage.
- It is recognised that this may not be possible or appropriate in all circumstances. These statements of relative accuracy and confidence of the estimate should be compared with production data, where available.

- The relative accuracy of the Coal Reserve estimate is reflected in the reporting of the Coal Reserve as per the guidelines of the JORC Code (2012).
- The statement relates to global estimates of coal tonnes and quality.
- Modifying factors are defined in accuracy and confidence of PFS level



Appendix A: Historical drillholes used in updated Coal Resource estimate

CKB-002 415120.9 5486218 1907.9 58.6 0 -90 CKB-004 415154.4 5467765 1896 67.4 0 -90 CKB-006 415200 5468311 1906.1 105.5 0 -90 CKB-006 415226.5 5467836 1899.1 81.7 0 -90 CKB-010 41526.5 5467336 1899.1 81.7 0 -90 CKB-011 41518.8 5468253 1911.9 62.2 0 -90 CKB-017 415014.3 5467664 1869 29.3 0 -90 CKB-042 41520.1 5468344 1902.2 39.2 0 -90 CKB-042 41520.1.4 5468321 1904 48 0 -90 CKB-054 41507.1 5468210 1802.7 70 0 -90 CKB-054 41507.1 546772 1870.2 57.3 0 -90 CKB-064 41507.1 <t< th=""><th></th><th>-</th><th></th><th></th><th></th><th></th><th>D: (0)</th></t<>		-					D: (0)
CK8-004 415154.4 5467955 1896 67.4 0 -90 CK8-005 415150.6 5467766 1883.4 52.5 0 -90 CK8-006 415250 5468311 1906.61.9 0 -90 CK8-008 415226.5 5467936 1899.1 81.7 0 -90 CK8-010 415168.8 5468235 1911.9 62.2 0 -90 CK8-011 415108.3 5467664 1869 29.3 0 -90 CK8-014 415227 5468344 1902.2 39.2 0 -90 CK8-039 415147.7 5468210 1912 69.3 0 -90 CK8-047 415201.8 5467852 1892.7 70 0 -90 CK8-044 415097.1 5467572 1870.2 57.3 0 -90 CK8-066 415016.8 5467735 1877.7 38.9 0 -90 CK8-066 415016.1 5467698	Hole ID	Easting (m)	Northing (m)	RL (m)	Depth (m)	Azimuth (°)	Dip (°)
CKB-005 415150.6 5467766 1883.4 52.5 0 -90 CKB-006 415250 5468326 1906.6 61.9 0 -90 CKB-008 415226.5 5467936 1899.1 81.7 0 -90 CKB-010 415226.5 5467936 1899.1 81.7 0 -90 CKB-011 415104.3 5468263 1911.9 62.2 0 -90 CKB-014 415014.3 5467664 1869 29.3 0 -90 CKB-024 415201.4 5468301 1902.2 39.2 0 -90 CKB-034 415017.5 5468210 1912 69.3 0 -90 CKB-044 415201.4 5468321 1904 48 0 -90 CKB-054 41507.1 546772 1870.2 57.3 0 -90 CKB-064 414958.3 5467753 1875.7 38.9 0 -90 CKB-067 415016.6						-	
CK8-006 415250 5468311 1906.1 105.5 0 -90 CK8-008 415218.9 5468326 1906 61.9 0 -90 CK8-008 41528.6 5467336 1899.1 81.7 0 -90 CK8-010 415168.8 5468253 1911.9 62.2 0 -90 CK8-017 415014.3 5467864 1869 29.3 0 -90 CK8-017 415014.3 5467864 1869 29.3 0 -90 CK8-024 415227 5468344 1902.2 39.2 0 -90 CK8-044 41521.4 5468321 1904 48 0 -90 CK8-047 41510.8 5467952 1892.7 70 0 -90 CK8-054 41509.5 5467737 1875.7 38.9 0 -90 CK8-064 414958.3 5467737 1875.7 38.9 0 -90 CK8-067 41501.5 5						-	
CKB-008 415318.9 5468326 1906 61.9 0 -90 CKB-009 415226.5 5467936 1899.1 81.7 0 -90 CKB-010 415108.8 5468253 1911.9 62.2 0 -90 CKB-015 415108.1 5468300 1903.7 68 0 -90 CKB-014 41502.2 5468344 1902.2 39.2 0 -90 CKB-042 415227 5468344 1902.2 39.2 0 -90 CKB-042 415214.4 5468321 1904 48 0 -90 CKB-042 415105.6 5467952 1892.7 70 0 -90 CKB-063 415017.1 5467729 1869.9 23.1 0 -90 CKB-064 415018.5 5467737 1875.7 38.9 0 -90 CKB-064 415016.5 5467685 1865.7 7.3 0 -90 CKB-064 415016.5							
CKB-009 415226.5 5467936 1899.1 81.7 0 -90 CKB-010 415188.8 5468253 1911.9 62.2 0 -90 CKB-017 415014.3 5468263 1903.7 68 0 -90 CKB-017 415014.3 5467664 1869 29.3 0 -90 CKB-024 415227 5468324 1902.2 39.2 0 -90 CKB-042 415214.4 5468321 1904 48 0 -90 CKB-044 415103.8 5467409 1860.5 71 0 -90 CKB-054 41507.6 546752 1870.2 57.3 0 -90 CKB-064 414958.3 5467737 1875.7 38.9 0 -90 CKB-064 415016.1 5467733 1879.5 44.2 0 -90 CKB-064 415016.1 5467685 1865.1 19.8 0 -90 CKB-072 415016.5							
CKB-010 415168.8 5468253 1911.9 62.2 0 -90 CKB-015 415108.1 546664 1869 29.3 0 -90 CKB-017 415014.3 5467664 1869 29.3 0 -90 CKB-024 415227 5468344 1902.2 39.2 0 -90 CKB-039 415147.7 5468210 1912 69.3 0 -90 CKB-047 415130.8 5467409 1860.5 71 0 -90 CKB-047 415105.6 5467952 1892.7 70 0 -90 CKB-064 415097.1 546772 1870.2 57.3 0 -90 CKB-064 414958.3 5467735 1872.7 23.1 0 -90 CKB-064 415056.3 5467735 1875.7 38.9 0 -90 CKB-064 415056.3 546768 1870.6 19.8 0 -90 CKB-072 415016.1							
CKB-015 415108.1 5468300 1903.7 68 0 -90 CKB-017 415014.3 5467664 1869 29.3 0 -90 CKB-024 415227 5468344 1902.2 39.2 0 -90 CKB-039 415147.7 5468210 1912 66.3 0 -90 CKB-042 415201.4 5468321 1904 48 0 -90 CKB-042 415105.6 5467952 1892.7 70 0 -90 CKB-054 415097.1 5467572 1870.2 57.3 0 -90 CKB-064 415056.3 5467755 1872.7 23.1 0 -90 CKB-067 41510.6 5467753 1872.7 23.1 0 -90 CKB-067 41510.6 5467753 1875.7 38.9 0 -90 CKB-067 41510.6 5467695 1869.1 19.9 0 -90 CKB-070 41494.9 <td< td=""><td></td><td></td><td></td><td></td><td></td><td></td><td></td></td<>							
CKB-017 415014.3 5467664 1869 29.3 0 -90 CKB-024 415227 5468344 1902.2 39.2 0 -90 CKB-039 415147.7 5468210 1912 69.3 0 -90 CKB-042 415201.4 5468211 1904 48 0 -90 CKB-047 415130.8 5467409 1860.5 71 0 -90 CKB-053 415105.6 5467572 1870.2 57.3 0 -90 CKB-064 414958.3 5467755 1872.7 23.1 0 -90 CKB-065 415016.8 5467753 1879.5 44.2 0 -90 CKB-064 414978 5467658 1870.6 19.8 0 -90 CKB-064 415016.1 5467753 1879.5 44.2 0 -90 CKB-070 414978 5467665 1866.6 8.6 0 -90 CKB-071 414978			5468253				
CKB-024 415227 5468344 1902.2 39.2 0 -90 CKB-039 415147.7 5468210 1912 69.3 0 -90 CKB-042 415201.4 5468321 1904 48 0 -90 CKB-047 415130.8 5467409 1860.5 71 0 90 CKB-053 415105.6 5467952 1892.7 70 0 -90 CKB-064 415097.1 5467572 1870.2 57.3 0 -90 CKB-065 415011.8 5467755 1872.7 23.1 0 -90 CKB-066 415056.3 5467737 1875.5 38.9 0 -90 CKB-067 415101.6 5467698 1870.6 19.8 0 -90 CKB-070 414978 5467695 1865.7 3 0 -90 CKB-072 415016.5 5467351 1865.7 1 0 -90 CKB-074 415048.1 54	CKB-015		5468300				
CKB-039 415147.7 5468210 1912 69.3 0 -90 CKB-042 415201.4 5468321 1904 48 0 -90 CKB-047 415130.8 5467409 1860.5 71 0 -90 CKB-054 415097.1 5467522 1870.2 57.3 0 -90 CKB-064 414958.3 5467729 1869.9 23.1 0 -90 CKB-065 415016.1 5467753 1872.7 23.1 0 -90 CKB-066 415056.3 5467753 1875.7 38.9 0 -90 CKB-067 415101.6 5467753 1879.5 44.2 0 -90 CKB-068 415016.1 5467698 1869.1 19.9 0 -90 CKB-072 414978 5467665 1866.5 7.3 0 -90 CKB-074 414972.2 5467635 1865.2 13 0 -90 CKB-074 41504.1		415014.3	5467664			-	
CKB-042 415201.4 5468321 1904 48 0 -90 CKB-047 415130.8 5467409 1860.5 71 0 -90 CKB-053 415105.6 5467952 1892.7 70 0 -90 CKB-054 415997.1 5467572 1872.7 23.1 0 -90 CKB-064 414958.3 5467735 1872.7 23.1 0 -90 CKB-066 415056.3 5467753 1875.7 38.9 0 -90 CKB-068 415016.1 5467695 189.1 19.9 0 -90 CKB-070 414964.9 5467635 1865.6 7.3 0 -90 CKB-072 415016.5 5467948 1861.1 14.4 0 -90 CKB-073 414949.3 5467581 1865.2 13 0 -90 CKB-074 415048.1 5467467 1867.4 28.6 0 -90 CKB-076 414993.5							
CKB-047 415130.8 5467409 1860.5 71 0 -90 CKB-053 415105.6 5467952 1892.7 70 0 -90 CKB-054 415097.1 5467572 1870.2 57.3 0 -90 CKB-064 414958.3 5467775 1875.7 23.1 0 -90 CKB-064 41501.8 5467737 1875.7 38.9 0 -90 CKB-064 41501.6 5467753 1870.6 19.8 0 -90 CKB-064 41501.1 5467698 1870.6 19.8 0 -90 CKB-070 414944.9 5467666 1866.6 8.6 0 -90 CKB-071 41494.9 5467581 1865.7 3 0 -90 CKB-073 41494.3 5467581 1862.9 8.1 0 -90 CKB-074 415048.1 5467577 1867.4 28.6 0 -90 CKB-075 41499.3		415147.7	5468210			0	-90
CKB-053 415105.6 5467952 1892.7 70 0 -90 CKB-054 415097.1 5467572 1870.2 57.3 0 -90 CKB-064 414958.3 5467729 1869.9 23.1 0 -90 CKB-065 415011.8 5467735 1872.7 23.1 0 -90 CKB-066 415066.3 5467735 1875.7 38.9 0 -90 CKB-067 415100.6 5467753 1879.5 44.2 0 -90 CKB-069 414978 5467695 1869.1 19.9 0 -90 CKB-071 414972.2 5467635 1865. 7.3 0 -90 CKB-072 415016.5 5467948 1861.1 14.4 0 -90 CKB-073 414949.3 5467581 1865.2 13 0 -90 CKB-074 415048.1 5467467 1859.4 22.2 0 -90 CKB-074 415995.8							
CKB-054 415097.1 5467572 1870.2 57.3 0 -90 CKB-064 414958.3 5467729 1869.9 23.1 0 -90 CKB-065 415011.8 5467737 1872.7 23.1 0 -90 CKB-066 415056.3 5467737 1875.7 38.9 0 -90 CKB-067 415100.6 5467753 1879.5 44.2 0 -90 CKB-068 415016.1 5467698 1870.6 19.8 0 -90 CKB-070 414978 5467695 1866.7 0 -90 CKB-072 CKB-072 415016.5 5467948 1861.1 14.4 0 -90 CKB-073 414949.3 5467581 1862.9 8.1 0 -90 CKB-074 415048.1 5467582 1865.7 13 0 -90 CKB-076 414995.8 5467467 1859.4 22.2 0 -90 CKB-077 415047.5<	CKB-047	415130.8	5467409	1860.5		0	-90
CKB-064 414958.3 5467729 1869.9 23.1 0 -90 CKB-065 415011.8 5467735 1872.7 23.1 0 -90 CKB-066 415056.3 5467735 1875.7 38.9 0 -90 CKB-067 415100.6 5467753 1879.5 44.2 0 -90 CKB-068 415016.1 5467698 1869.1 19.9 0 -90 CKB-069 414978 5467695 1869.1 19.9 0 -90 CKB-070 414964.9 5467635 1865 7.3 0 -90 CKB-072 415016.5 5467948 1861.1 14.4 0 -90 CKB-073 41499.3 5467581 1865.2 13 0 -90 CKB-074 414995.8 5467467 1859.4 22.2 0 -90 CKB-075 414995.8 5467470 1860.9 27.2 0 -90 CKB-074 415032.9	CKB-053		5467952			0	
CKB-065 415011.8 5467735 1872.7 23.1 0 -90 CKB-066 415056.3 5467737 1875.7 38.9 0 -90 CKB-067 415100.6 5467753 1879.5 44.2 0 -90 CKB-068 415016.1 5467698 1870.6 19.8 0 -90 CKB-069 414978 5467695 1869.1 19.9 0 -90 CKB-070 414974.9 5467666 1866.6 8.6 0 -90 CKB-071 414972.2 5467635 1865 7.3 0 -90 CKB-072 415016.5 5467948 1861.1 14.4 0 -90 CKB-073 414997.5 5467581 1862.9 8.1 0 -90 CKB-074 415048.1 5467577 1867.4 28.6 0 -90 CKB-075 414997.5 5467407 1860.9 27.2 0 -90 CKB-074 415082.3	CKB-054	415097.1	5467572	1870.2	57.3	0	-90
CKB-066 415056.3 5467737 1875.7 38.9 0 -90 CKB-067 415100.6 5467753 1879.5 44.2 0 -90 CKB-068 415016.1 5467698 1870.6 19.8 0 -90 CKB-069 414978 5467695 1869.1 19.9 0 -90 CKB-070 414964.9 5467666 1866.6 8.6 0 -90 CKB-071 414972.2 5467635 1865 7.3 0 -90 CKB-073 414949.3 5467581 1862.9 8.1 0 -90 CKB-074 415048.1 546752 1865.2 13 0 -90 CKB-075 414995.8 5467467 1859.4 22.2 0 -90 CKB-074 415047.5 5467470 1860.9 27.2 0 -90 CKB-078 414995.8 5467414 1858.7 17.5 0 -90 CKB-078 415082.3	CKB-064	414958.3	5467729	1869.9		0	-90
CKB-067 415100.6 5467753 1879.5 44.2 0 -90 CKB-068 415016.1 5467698 1870.6 19.8 0 -90 CKB-069 414978 5467695 1869.1 19.9 0 -90 CKB-070 414964.9 5467666 1866.6 8.6 0 -90 CKB-071 414972.2 5467635 1865 7.3 0 -90 CKB-072 415016.5 5467948 1861.1 14.4 0 -90 CKB-073 414949.3 5467581 1862.9 8.1 0 -90 CKB-074 415048.1 5467577 1867.4 28.6 0 -90 CKB-075 41499.3 5467467 1859.4 22.2 0 -90 CKB-074 415047.5 5467470 1860.9 27.2 0 -90 CKB-077 415032.9 5467414 1858.7 17.5 0 -90 CKB-080 41522.7	CKB-065	415011.8	5467735	1872.7	23.1	0	-90
CKB-068 415016.1 5467698 1870.6 19.8 0 -90 CKB-069 414978 5467695 1869.1 19.9 0 -90 CKB-070 414964.9 5467666 1866.6 8.6 0 -90 CKB-071 414972.2 5467635 1865 7.3 0 -90 CKB-072 415016.5 5467948 1861.1 14.4 0 -90 CKB-073 414949.3 5467581 1862.9 8.1 0 -90 CKB-074 415048.1 5467577 1867.4 28.6 0 -90 CKB-075 414995.8 5467467 1859.4 22.2 0 -90 CKB-076 414995.8 5467417 1858.7 17.5 0 -90 CKB-078 414983.6 5467414 1858.7 17.5 0 -90 CKB-079 415032.9 5467414 1858.4 21.6 0 -90 CKB-082 415227	CKB-066	415056.3	5467737	1875.7	38.9	0	-90
CKB-06941497854676951869.119.90-90CKB-070414964.954676661866.68.60-90CKB-071414972.2546763518657.3090CKB-072415016.554679481861.114.40-90CKB-073414949.354675811862.98.10-90CKB-074415048.154675771867.428.60-90CKB-075414995.854674671859.422.20-90CKB-076414995.854674701860.927.20-90CKB-074415047.554674701860.927.20-90CKB-078414983.654674141858.717.50-90CKB-079415032.954674141858.421.60-90CKB-080415082.354674141859.531.20-90CKB-08241522754684541893.219.80-90CKB-083415253.954684161896.7450-90CKB-084415349.754682841911.467.40-90CKB-08541527354684731890.827.70-90CKB-08641527354684731890.827.70-90CKB-08641527354684731890.827.70-90CKB-08641527354684731890.827.70-90 <t< td=""><td>CKB-067</td><td>415100.6</td><td>5467753</td><td>1879.5</td><td>44.2</td><td>0</td><td>-90</td></t<>	CKB-067	415100.6	5467753	1879.5	44.2	0	-90
CKB-070414964.954676661866.68.60-90CKB-071414972.2546763518657.30-90CKB-072415016.554679481861.114.40-90CKB-073414949.354675811862.98.10-90CKB-074415048.154675771867.428.60-90CKB-07541499.554675821865.2130-90CKB-07641499.854674671859.422.20-90CKB-077415047.554674671859.422.20-90CKB-078414983.654674141858.717.50-90CKB-079415032.954674141858.421.60-90CKB-080415023.354674141859.531.20-90CKB-08241522754684541893.219.80-90CKB-08441523.954684161896.7450-90CKB-08541527354684731890.827.70-90CKB-084415349.754684561886.930.70-90CKB-08541527354684561886.930.70-90CKB-08641532.154684681880.536.30-90CKB-08741540354684681880.536.30-90CKB-08941536.854664681880.536.30-90	CKB-068	415016.1	5467698	1870.6	19.8	0	-90
CKB-071414972.2546763518657.30-90CKB-072415016.554679481861.114.40-90CKB-073414949.354675811862.98.10-90CKB-074415048.154675771867.428.60-90CKB-075414997.554675821865.2130-90CKB-076414995.854674671859.422.20-90CKB-077415047.554674701860.927.20-90CKB-078414983.654674141858.717.50-90CKB-079415032.954674141858.421.60-90CKB-080415082.354674141859.531.20-90CKB-080415082.354684411893.219.80-90CKB-08241522754684541893.219.80-90CKB-083415253.954684161896.7450-90CKB-084415349.754682841911.467.40-90CKB-08541527354684731890.827.70-90CKB-086415329.154684561886.930.70-90CKB-086415292.254685371884.580-90CKB-08441520.254685371884.536.30-90CKB-08941536.854673471856.836.30-90 <tr< td=""><td>CKB-069</td><td>414978</td><td>5467695</td><td>1869.1</td><td>19.9</td><td>0</td><td>-90</td></tr<>	CKB-069	414978	5467695	1869.1	19.9	0	-90
CKB-072415016.554679481861.114.40-90CKB-073414949.354675811862.98.10-90CKB-074415048.154675771867.428.60-90CKB-075414997.554675821865.2130-90CKB-076414995.854674671859.422.20-90CKB-077415047.554674701860.927.20-90CKB-078414983.654674141858.717.50-90CKB-079415032.954674141859.531.20-90CKB-080415082.354674141859.7450-90CKB-08241522754684541893.219.80-90CKB-083415253.954684161896.7450-90CKB-084415349.754682841911.467.40-90CKB-08541527354684731890.827.70-90CKB-086415329.154684561886.930.70-90CKB-08741540354684561886.930.70-90CKB-08841529.254684571884.580-90CKB-089415365.8546673101854.536.30-90CKB-090415118.554673041856.530.90-90CKB-091414981.654673041856.530.90-90 <t< td=""><td>CKB-070</td><td>414964.9</td><td>5467666</td><td>1866.6</td><td>8.6</td><td>0</td><td>-90</td></t<>	CKB-070	414964.9	5467666	1866.6	8.6	0	-90
CKB-073414949.354675811862.98.10-90CKB-074415048.154675771867.428.60-90CKB-075414997.554675821865.2130-90CKB-076414995.854674671859.422.20-90CKB-077415047.554674701860.927.20-90CKB-078414983.654674141858.717.50-90CKB-079415032.954674141858.421.60-90CKB-080415082.354674141859.531.20-90CKB-08241522754684541893.219.80-90CKB-083415253.954684161896.7450-90CKB-084415349.754682841911.467.40-90CKB-08541527354684731890.827.70-90CKB-086415329.154684561886.930.70-90CKB-08741540354684561886.930.70-90CKB-08841529.254685371884.580-90CKB-089415365.854673471856.838.30-90CKB-089415365.854673471856.838.30-90CKB-091414981.654673101858.423.80-90CKB-091414981.654673041856.530.90-90<	CKB-071	414972.2	5467635	1865	7.3	0	-90
CKB-074415048.154675771867.428.60-90CKB-075414997.554675821865.2130-90CKB-076414995.854674671859.422.20-90CKB-077415047.554674701860.927.20-90CKB-078414983.654674141858.717.50-90CKB-079415032.954674141858.421.60-90CKB-080415082.354674141859.531.20-90CKB-08241522754684541893.219.80-90CKB-083415253.954684161896.7450-90CKB-084415349.754682841911.467.40-90CKB-08441529.154684731890.827.70-90CKB-08641529.154684561886.930.70-90CKB-08741540354684561886.930.70-90CKB-088415290.254685371884.580-90CKB-089415365.8546673471856.8380-90CKB-090415118.554673101858.423.80-90CKB-091414981.654673041856.530.90-90CKB-092415028.954672001856.460.70-90CKB-094415316.45467282185875.50-90 </td <td>CKB-072</td> <td>415016.5</td> <td>5467948</td> <td>1861.1</td> <td>14.4</td> <td>0</td> <td>-90</td>	CKB-072	415016.5	5467948	1861.1	14.4	0	-90
CKB-075414997.554675821865.2130-90CKB-076414995.854674671859.422.20-90CKB-077415047.554674701860.927.20-90CKB-078414983.654674141858.717.50-90CKB-079415032.954674141858.421.60-90CKB-080415082.354674141859.531.20-90CKB-08241522754684541893.219.80-90CKB-083415253.954684161896.7450-90CKB-084415349.754682841911.467.40-90CKB-08541527354684731890.827.70-90CKB-086415329.154684981888.122.40-90CKB-08741540354684561886.930.70-90CKB-088415290.254685371884.580-90CKB-089415365.854673471856.8380-90CKB-090415118.554673101858.423.80-90CKB-091414981.654673041856.530.90-90CKB-093415216.254672901856.460.70-90CKB-094415316.45467282185875.50-90	CKB-073	414949.3	5467581	1862.9	8.1	0	-90
CKB-076414995.854674671859.422.20-90CKB-077415047.554674701860.927.20-90CKB-078414983.654674141858.717.50-90CKB-079415032.954674141858.421.60-90CKB-080415082.354674141859.531.20-90CKB-08241522754684541893.219.80-90CKB-083415253.954684161896.7450-90CKB-084415349.754682841911.467.40-90CKB-08541527354684731890.827.70-90CKB-086415329.154684561886.930.70-90CKB-088415290.254685371884.580-90CKB-089415365.854673471856.8380-90CKB-090415118.554673471856.8380-90CKB-091414981.654673041856.530.90-90CKB-092415028.95467282185875.50-90	CKB-074	415048.1	5467577	1867.4	28.6	0	-90
CKB-077415047.554674701860.927.20-90CKB-078414983.654674141858.717.50-90CKB-079415032.954674141858.421.60-90CKB-080415082.354674141859.531.20-90CKB-08241522754684541893.219.80-90CKB-083415253.954684161896.7450-90CKB-084415349.754682841911.467.40-90CKB-08541527354684731890.827.70-90CKB-086415329.154684981888.122.40-90CKB-08741540354684561886.930.70-90CKB-088415290.254685371884.580-90CKB-089415365.854673471856.8380-90CKB-090415118.554673041856.530.90-90CKB-091414981.654673041856.530.90-90CKB-093415216.254672901856.460.70-90CKB-094415316.45467282185875.50-90	CKB-075	414997.5	5467582	1865.2	13	0	-90
CKB-078414983.654674141858.717.50-90CKB-079415032.954674141858.421.60-90CKB-080415082.354674141859.531.20-90CKB-08241522754684541893.219.80-90CKB-083415253.954684161896.7450-90CKB-084415349.754682841911.467.40-90CKB-08541527354684731890.827.70-90CKB-086415329.154684981888.122.40-90CKB-08741540354684561886.930.70-90CKB-088415290.254685371884.580-90CKB-089415365.854673471856.836.30-90CKB-091411981.654673101858.423.80-90CKB-092415028.954673041856.530.90-90CKB-093415216.25467282185875.50-90	CKB-076	414995.8	5467467	1859.4	22.2	0	-90
CKB-079415032.954674141858.421.60-90CKB-080415082.354674141859.531.20-90CKB-08241522754684541893.219.80-90CKB-083415253.954684161896.7450-90CKB-084415349.754682841911.467.40-90CKB-08541527354684731890.827.70-90CKB-086415329.154684981888.122.40-90CKB-08741540354684561886.930.70-90CKB-088415290.254685371884.580-90CKB-089415365.854684681890.536.30-90CKB-090415118.554673101858.423.80-90CKB-091414981.654673041856.530.90-90CKB-093415216.254672901856.460.70-90CKB-094415316.45467282185875.50-90	CKB-077	415047.5	5467470	1860.9	27.2	0	-90
CKB-080415082.354674141859.531.20-90CKB-08241522754684541893.219.80-90CKB-083415253.954684161896.7450-90CKB-084415349.754682841911.467.40-90CKB-08541527354684731890.827.70-90CKB-086415329.154684981888.122.40-90CKB-08741540354684561886.930.70-90CKB-088415290.254685371884.580-90CKB-089415365.854684681890.536.30-90CKB-090415118.554673471856.8380-90CKB-091414981.654673041856.530.90-90CKB-093415216.254672901856.460.70-90CKB-094415316.45467282185875.50-90	CKB-078	414983.6	5467414	1858.7	17.5	0	-90
CKB-08241522754684541893.219.80-90CKB-083415253.954684161896.7450-90CKB-084415349.754682841911.467.40-90CKB-08541527354684731890.827.70-90CKB-086415329.154684981888.122.40-90CKB-08741540354684561886.930.70-90CKB-088415290.254685371884.580-90CKB-089415365.854684681890.536.30-90CKB-090415118.554673471856.8380-90CKB-091414981.654673041856.530.90-90CKB-093415216.254672901856.460.70-90CKB-094415316.45467282185875.50-90	CKB-079	415032.9	5467414	1858.4	21.6	0	-90
CKB-083415253.954684161896.7450-90CKB-084415349.754682841911.467.40-90CKB-08541527354684731890.827.70-90CKB-086415329.154684981888.122.40-90CKB-08741540354684561886.930.70-90CKB-088415290.254685371884.580-90CKB-089415365.854684681890.536.30-90CKB-090415118.554673471856.8380-90CKB-091414981.654673041856.530.90-90CKB-093415216.254672901856.460.70-90CKB-094415316.45467282185875.50-90	CKB-080	415082.3	5467414	1859.5	31.2	0	-90
CKB-084415349.754682841911.467.40-90CKB-08541527354684731890.827.70-90CKB-086415329.154684981888.122.40-90CKB-08741540354684561886.930.70-90CKB-088415290.254685371884.580-90CKB-089415365.854684681890.536.30-90CKB-090415118.554673471856.8380-90CKB-091414981.654673041856.530.90-90CKB-093415216.254672901856.460.70-90CKB-094415316.45467282185875.50-90	CKB-082	415227	5468454	1893.2	19.8	0	-90
CKB-08541527354684731890.827.70-90CKB-086415329.154684981888.122.40-90CKB-08741540354684561886.930.70-90CKB-088415290.254685371884.580-90CKB-089415365.854684681890.536.30-90CKB-090415118.554673471856.8380-90CKB-091414981.654673101858.423.80-90CKB-092415028.954673041856.530.90-90CKB-093415216.254672901856.460.70-90CKB-094415316.45467282185875.50-90	CKB-083	415253.9	5468416	1896.7	45	0	-90
CKB-086415329.154684981888.122.40-90CKB-08741540354684561886.930.70-90CKB-088415290.254685371884.580-90CKB-089415365.854684681890.536.30-90CKB-090415118.554673471856.8380-90CKB-091414981.654673101858.423.80-90CKB-092415028.954673041856.530.90-90CKB-093415216.254672901856.460.70-90CKB-094415316.45467282185875.50-90	CKB-084	415349.7	5468284	1911.4	67.4	0	-90
CKB-08741540354684561886.930.70-90CKB-088415290.254685371884.580-90CKB-089415365.854684681890.536.30-90CKB-090415118.554673471856.8380-90CKB-091414981.654673101858.423.80-90CKB-092415028.954673041856.530.90-90CKB-093415216.254672901856.460.70-90CKB-094415316.45467282185875.50-90	CKB-085	415273	5468473	1890.8	27.7	0	-90
CKB-088415290.254685371884.580-90CKB-089415365.854684681890.536.30-90CKB-090415118.554673471856.8380-90CKB-091414981.654673101858.423.80-90CKB-092415028.954673041856.530.90-90CKB-093415216.254672901856.460.70-90CKB-094415316.45467282185875.50-90	CKB-086	415329.1	5468498	1888.1	22.4	0	-90
CKB-089415365.854684681890.536.30-90CKB-090415118.554673471856.8380-90CKB-091414981.654673101858.423.80-90CKB-092415028.954673041856.530.90-90CKB-093415216.254672901856.460.70-90CKB-094415316.45467282185875.50-90	CKB-087	415403	5468456	1886.9	30.7	0	-90
CKB-090415118.554673471856.8380-90CKB-091414981.654673101858.423.80-90CKB-092415028.954673041856.530.90-90CKB-093415216.254672901856.460.70-90CKB-094415316.45467282185875.50-90	CKB-088	415290.2	5468537	1884.5	8	0	-90
CKB-091414981.654673101858.423.80-90CKB-092415028.954673041856.530.90-90CKB-093415216.254672901856.460.70-90CKB-094415316.45467282185875.50-90	CKB-089	415365.8	5468468	1890.5	36.3	0	-90
CKB-092415028.954673041856.530.90-90CKB-093415216.254672901856.460.70-90CKB-094415316.45467282185875.50-90	CKB-090	415118.5	5467347	1856.8	38	0	-90
CKB-093 415216.2 5467290 1856.4 60.7 0 -90 CKB-094 415316.4 5467282 1858 75.5 0 -90	CKB-091	414981.6	5467310	1858.4	23.8	0	-90
CKB-094 415316.4 5467282 1858 75.5 0 -90	CKB-092	415028.9	5467304	1856.5	30.9	0	-90
	CKB-093	415216.2	5467290	1856.4	60.7	0	-90
CKB-095 415229.2 5467405 1864.1 61.8 0 -90	CKB-094	415316.4	5467282	1858	75.5	0	-90
	CKB-095	415229.2	5467405	1864.1	61.8	0	-90

Table 9. Drillholes completed by third parties between 1968 and 1976



CKB-096	415213.1	5467183	1852	62.6	0	-90
CKB-097	415072.7	5467325	1856.2	40.9	0	-90
CKB-098	415076.3	5467241	1855.3	43.2	0	-90
CKB-099	415115.7	5467255	1851.7	47.4	0	-90
CKB-100	415109.1	5467660	1875.5	45	0	-90
CKB-101	415189.6	5467652	1881.6	59	0	-90
CKB-102	415128.4	5467820	1885.4	53.6	0	-90
CKB-103	415085.2	5468091	1903.5	49.4	0	-90
CKB-104	415235.8	5468084	1915.6	77.8	0	-90
CKB-105	415154.3	5468088	1908.4	60.2	0	-90
CKB-106	415019.7	5467509	1861.8	13.5	0	-90
CKB-107	415057.3	5467517	1854.7	20.2	0	-90
CKB-108	415108.3	5467520	1867	35.1	0	-90
CKB-109	415155.8	5467529	1871.3	50.1	0	-90
CKB-110	415207.6	5467531	1874.8	58.8	0	-90
CKB-111	415570.6	5468449	1887	45.4	0	-90
CKB-112	415474.4	5468487	1883	26.6	0	-90
CKB-115	415426.9	5468391	1897.6	47.9	0	-90
CKB-116	415296.3	5467544	1881.9	68.8	0	-90
CKB-117	415292.1	5468363	1900.8	55.8	0	-90
CKB-118	415035.8	5467814	1877.8	32.8	0	-90
CKB-119	415244.7	5467857	1898	71.8	0	-90
CKB-120	415176.4	5468407	1894.4	34.2	0	-90
CKB-121	415147.5	5467116	1853.1	62.9	0	-90
CKB-123	415195.7	5468497	1889.8	8.5	0	-90
CKB-124	415251.3	5468518	1887.5	8.5	0	-90
CKB-127	415016.5	5467948	1883.2	22.7	0	-90

Table 10. Drillholes completed under Aspire management between 2008 and 2012

				-				
Hole ID	Easting (m)	Northing (m)	RL (m)	Depth (m)	Azimuth (°)	Dip (°)	Year	Туре
DH200	415824.9	5467533	1887.439	178	0	-90	2008	Fully cored
DH201	416623.7	5467512	1843.201	196.5	0	-90	2008	Fully cored
DH202	417893.3	5467461	1812.92	79	0	-90	2008	Fully cored
DH203	419022.6	5468294	1821.82	418	0	-90	2008	Fully cored
DH204	417240.8	5468706	1844.45	200.5	0	-90	2008	Fully cored
DH205	420006.4	5470269	1812.88	148	0	-90	2008	Fully cored
DH206	416593.2	5466712	1827.83	148	0	-90	2008	Fully cored
DH207	422738.1	5468592	1770.28	520	0	-90	2008	Fully cored
DH208	415357.9	5467010	1848.18	160.5	0	-90	2010	Partially cored
DH209	416247.6	5466903	1838.48	225.8	0	-90	2010	Partially cored
DH210	416207.1	5468146	1868.182	109	0	-90	2010	Partially cored
DH211	416496.7	5468709	1847.95	94.1	0	-90	2010	Partially cored
DH212	416941	5468182	1834.32	181	0	-90	2010	Partially cored
DH213	416945.9	5466869	1820.81	286.6	0	-90	2010	Partially cored
DH214	417741.8	5466844	1809.08	152.8	0	-90	2010	Partially cored
DH215	416072.4	5467509	1870.93	189.5	0	-90	2010	Partially cored
DH216	416788	5467829	1839.51	200.6	0	-90	2010	Partially cored
DH217	416859	5469169	1856.82	108.6	0	-90	2010	Partially cored
DH218	417339.7	5467499	1820.26	242.4	0	-90	2010	Partially cored
DH219	418092.5	5467497	1810.88	188.6	0	-90	2010	Partially cored
DH220	417701	5468144	1821.82	274.1	0	-90	2010	Partially cored



DH222 41844.3. 5468147 1814.65 310.3 0 -90 2010 Partially cored DH223 41883.1. 5467593 1803.98 193 0 -90 2010 Partially cored DH225 41885.5. 546810 1815.97 331.6 0 -90 2010 Partially cored DH226 41885.5. 5468405 185.85 197.5 0 -90 2010 Partially cored DH228 41850.5 5468450 185.85 197.5 0 -90 2010 Partially cored DH229 41850.9 5470371 1861.22 37.8 0 -90 2010 Partially cored DH234 41562.8 5467300 1866.03 161.7 0 -90 2010 Partially cored DH234 417692.4 5467764 183.743 198 0 -90 2010 Partially cored DH234 417694.5 5467698 133.2 186 0 -90	DH221	418102.8	5468797	1832.09	173.6	0	-90	2010	Partially cored
DH223 41883.3.1 5467593 1803.98 193 0 -90 2010 Partially cored DH224 41894.6 546810 1815.97 331.6 0 -90 2010 Partially cored DH226 41850.5 5469450 1853.85 197.5 0 -90 2010 Partially cored DH226 41850.5 5469450 1857.85 101.2 0 -90 2010 Partially cored DH229 41850.9 5470371 1861.22 37.8 0 -90 2010 Partially cored DH234 41562.8 5467300 1866.03 161.7 0 -90 2010 Partially cored DH234 416762.7 5467164 1803.36 220.2 0 -90 2010 Partially cored DH234 416763.4 546760 1807.36 327.5 0 -90 2010 Partially cored DH234 41568.9 5467580 1808.3 78 0 -90									-
DH224 4191946 5468100 1815.97 331.6 0 -90 2010 Partially cored DH225 418853.5 5468800 1853.85 197.5 0 -90 2010 Partially cored DH227 417754 5469448 1846.01 157.8 0 -90 2010 Partially cored DH228 418509 5470371 1861.22 37.8 0 -90 2010 Partially cored DH230 415628.6 5466894 1841.01 203.7 0 -90 2010 Partially cored DH234 415628.6 5467300 1865.743 198 0 -90 2010 Partially cored DH234 415628.6 5467467 1817.73 300.5 0 -90 2010 Partially cored DH234 415668.4 5467467 1818.73 186 0 -90 2010 Partially cored DH234 415668.4 5469498 193.22 186 0 -90 <td></td> <td></td> <td></td> <td></td> <td></td> <td></td> <td></td> <td></td> <td>-</td>									-
DH225 418853.5 5468800 1815.97 331.6 0 -90 2010 Partially cored DH227 417754 5469448 1846.01 157.8 0 -90 2010 Partially cored DH228 415764 546381 1887.65 101.2 0 -90 2010 Partially cored DH230 415846 5466894 1841.01 203.7 0 -90 2010 Partially cored DH231 416652.8 5467300 1865.73 198 0 -90 2010 Partially cored DH234 415760.4 5467167 1812.73 330.5 0 -90 2010 Partially cored DH234 415658.9 5467166 1807.96 273.5 0 -90 2010 Non-core DH234 415658.9 5467860 1807.96 273.5 0 -90 2010 Non-core DH234 415658.9 5469049 1808.93 78 0 -90 <td< td=""><td></td><td></td><td></td><td></td><td></td><td></td><td></td><td></td><td></td></td<>									
DH226 418505.5 5469450 1853.85 197.5 0 -90 2010 Partially cored DH227 417754 5469448 1846.01 157.8 0 -90 2010 Partially cored DH229 418509 5470371 1861.22 37.8 0 -90 2010 Partially cored DH230 415948.6 5466894 1841.01 203.7 0 -90 2010 Partially cored DH233 417642.5 5467100 1866.03 161.7 0 -90 2010 Partially cored DH233 418676.5 5467167 1812.73 330.5 0 -90 2010 Partially cored DH234 418676.5 5467986 1803.35 220.2 0 -90 2010 Non-core DH234 418679.4 546786 180.79 3 0 -90 2010 Non-core DH234 418609.4 546785 1888.3 186 0 -90 20									
DH227 417754 5469448 1846.01 157.8 0 -90 2010 Partially cored DH228 415764 5468361 1887.65 101.2 0 -90 2010 Partially cored DH230 415809 5470371 1861.22 37.8 0 -90 2010 Partially cored DH231 41562.8 5467300 1863.743 198 0 -90 2010 Partially cored DH234 417560.4 5467167 1812.73 330.5 0 -90 2010 Partially cored DH234 417560.4 5467166 1807.95 27.5 0 -90 2010 Non-core DH234 41568.9 54669049 1869.3 78 0 -90 2010 Non-core DH234 41568.9 5469783 188.3 186 0 -90 2010 Non-core DH234 41800.7 5468047 179.17 377.4 0 -90 2010									-
DH228 415764 5468361 1887,65 101.2 0 -90 2010 Partially cored DH239 418509 5470371 1861.22 37.8 0 -90 2010 Partially cored DH231 415628 5467300 1866.03 161.7 0 -90 2010 Partially cored DH232 417494.2 5468700 1835.743 198 0 -90 2010 Partially cored DH233 418672.7 5467154 1830.35 220.2 0 -90 2010 Partially cored DH234 41756.4 5467960 1807.96 273.5 0 -90 2010 Non-core DH234 418669.4 5467861 1861.79 93 0 -90 2010 Non-core DH234 418693.4 5468783 1888.3 186 0 -90 2010 Partially cored DH244 418593.4 5468747 1791.01 160.9 0 -90 20									-
DH229 418509 5470371 1861.22 37.8 0 -90 2010 Paritally cored DH230 415948.6 5466394 1841.01 203.7 0 -90 2010 Paritally cored DH231 415652.8 5467300 1835.743 198 0 -90 2010 Paritally cored DH233 416732.7 5467167 1812.73 330.5 0 -90 2010 Paritally cored DH234 415669.4 5467998 1933.22 186 0 -90 2010 Non-core DH233 415668.9 5469049 1869.83 78 0 -90 2010 Non-core DH234 41593.4 5469648 188.3 186 0 -90 2010 Non-core DH240 418512 5469788 1884.3 186 0 -90 2010 Paritally cored DH244 41980.7 5468047 1797.7 77.7 0 -90 2010									
DH230 415948.6 5466894 1841.01 203.7 0 -90 2010 Partially cored DH231 41562.8 5467300 1866.03 161.7 0 -90 2010 Partially cored DH233 416732.7 5467154 1835.743 198 0 -90 2010 Partially cored DH234 417560.4 5467166 1807.96 273.5 0 -90 2010 Partially cored DH236 418676.5 5467360 1807.96 273.5 0 -90 2010 Non-core DH236 418676.5 5469368 1933.22 186 0 -90 2010 Non-core DH234 41599.4 5468653 1888.3 186 0 -90 2010 Partially cored DH244 417848.9 5469158 1844.08 17.7 0 -90 2010 Partially cored DH244 419800.7 5468047 1791.01 160.9 -90 2010									-
DH231 415652.8 5467300 1886.03 161.7 0 -90 2010 Partially cored DH232 417494.2 5468700 1830.35 20.2 0 -90 2010 Partially cored DH234 417560.4 5467167 1812.73 330.5 0 -90 2010 Partially cored DH235 418676.5 5467980 1903.22 186 0 -90 2010 Non-core DH237 416568.9 5469049 1869.83 78 0 -90 2010 Non-core DH238 415993.4 5469658 1881.79 93 0 -90 2010 Non-core DH240 418512 5469788 1886.38 243.5 0 -90 2010 Partially cored DH244 419590.7 5468474 1791.01 160.9 0 -90 2010 Partially cored DH244 41990.7 5468404 1791.01 160.9 -90 2011 Par									
DH232 417494.2 5468700 1835.743 198 0 -90 2010 Partially cored DH233 417520.4 5467157 1830.35 20.2 0 -90 2010 Partially cored DH234 417560.4 5467167 1812.73 330.5 0 -90 2010 Partially cored DH236 415669.4 5467969 1807.96 273.5 0 -90 2010 Non-core DH237 415669.9 5469049 1869.83 78 0 -90 2010 Non-core DH238 415093.4 5468685 1881.79 93 0 -90 2010 Partially cored DH240 418512 5468718 1826.38 243.5 0 -90 2010 Partially cored DH241 41782.9 5468471 1780.66 271 0 -90 2010 Partially cored DH243 41980.7 5468047 1780.66 271 0 -90 201									
DH233 416732.7 5467154 1830.35 220.2 0 -90 2010 Partially cored DH234 417560.4 5467167 1817.73 330.5 0 -90 2010 Partially cored DH236 418676.5 5467980 1933.22 186 0 -90 2010 Non-core DH237 416568.9 5469049 1889.83 78 0 -90 2010 Non-core DH238 4115993.4 5468065 1881.79 93 0 -90 2010 Non-core DH249 418512 5469178 1826.38 243.5 0 -90 2010 Partially cored DH240 41959.4 5469168 1844.08 117.7 0 -90 2010 Partially cored DH244 41959.7 5468047 1780.66 271 0 -90 2010 Partially cored DH244 420397.7 5468047 1780.66 271 0 -90 2011									
DH234 417560.4 5467167 1812.73 330.5 0 -90 2010 Partially cored DH235 418676.5 5467860 1807.96 273.5 0 -90 2010 Partially cored DH236 415689.4 5469049 1869.83 78 0 -90 2010 Non-core DH238 41593.4 5468665 1881.79 93 0 -90 2010 Non-core DH240 418512 5468783 1888.3 186 0 -90 2010 Partially cored DH241 41748.9 5469158 1844.08 117.7 0 -90 2010 Partially cored DH243 41980.7 5468047 1780.66 271 0 -90 2010 Partially cored DH244 42037.7 5468047 1780.66 271 0 -90 2011 Partially cored DH244 42037.5 5467207 1842.68 233 0 -90 2011									
DH235 418676.5 5467860 1807.96 273.5 0 -90 2010 Partially cored DH236 415669.4 5467989 1933.22 186 0 -90 2010 Non-core DH237 41658.9 5468045 1869.83 78 0 -90 2010 Non-core DH238 415993.4 5468655 1881.79 93 0 -90 2010 Non-core DH240 4118512 5468778 1826.38 243.5 0 -90 2010 Partially cored DH241 417488.9 5469154 177.7 377.4 0 -90 2010 Partially cored DH243 419800.7 5468047 1791.01 160.9 0 -90 2010 Partially cored DH244 420397.7 5468047 1791.01 160.9 0 -90 2011 Partially cored DH244 416327.5 5468141 1777.917 147.6 0 -90 2011<									-
DH236 415669.4 5469049 1933.22 186 0 -90 2010 Non-core DH237 416588.9 5469049 1869.83 78 0 -90 2010 Non-core DH238 415993.4 5468665 1861.79 93 0 -90 2010 Non-core DH239 416009.8 5467853 1888.3 186 0 -90 2010 Partially cored DH240 418512 5468778 1826.38 243.5 0 -90 2010 Partially cored DH241 417489.9 5469158 1844.08 117.7 0 -90 2010 Partially cored DH243 419800.7 5468047 1791.01 160.9 0 -90 2010 Partially cored DH244 42037.7 5468047 1781.06 271 0 -90 2011 Partially cored DH244 416427.6 5467209 1842.5 255.8 0 -90 2011									
DH237 416568.9 5469049 1869.83 78 0 -90 2010 Non-core DH238 415933.4 5468665 1861.79 93 0 -90 2010 Non-core DH239 416009.8 5467853 1888.3 186 0 -90 2010 Partially cored DH240 418512 5468778 1826.38 243.5 0 -90 2010 Partially cored DH241 417488.9 5468424 1797.77 377.4 0 -90 2010 Partially cored DH244 420397.7 5468047 1780.66 271 0 -90 2010 Partially cored DH245 420217.5 546813 1777.917 147.6 0 -90 2011 Partially cored DH244 416036.7 5467207 1842.82 233.0 -90 2011 Partially cored DH244 416036.7 546722 1848.472 186.4 0 -90 2011 <									-
DH238 415993.4 5468665 1861.79 93 0 -90 2010 Non-core DH239 416009.8 5467853 1888.3 186 0 -90 2010 Partially cored DH240 418512 5468778 1826.38 243.5 0 -90 2010 Partially cored DH241 417488.9 5469158 1844.08 117.7 0 -90 2010 Partially cored DH244 419599.4 5468474 1791.01 160.9 0 -90 2010 Partially cored DH244 420397.7 5468047 1780.66 271 0 -90 2010 Partially cored DH245 420217.5 5468413 1777.917 147.6 0 -90 2011 Partially cored DH246 416036.7 5467207 1842.68 239.3 0 -90 2011 Partially cored DH244 416036.7 5467207 1842.68 289.3 180.5 0									
DH239 416009.8 5467853 1888.3 186 0 -90 2010 Non-core DH240 418512 5469768 1826.38 243.5 0 -90 2010 Partially cored DH241 417488.9 5469158 1844.08 117.7 0 -90 2010 Partially cored DH242 419599.4 5468047 1791.01 160.9 0 -90 2010 Partially cored DH244 42037.7 5468047 1780.66 271 0 -90 2010 Partially cored DH244 416327.6 5467207 1842.68 239.3 0 -90 2011 Partially cored DH244 416036.7 5467209 1855.83 189.5 0 -90 2011 Non-core DH248 416036.7 5467202 1854.83 188.40 186.4 0 -90 2011 Non-core DH254 416342.8 5467512 1854.91 186.4 0 <td< td=""><td></td><td></td><td></td><td></td><td></td><td></td><td></td><td></td><td></td></td<>									
DH240 418512 5468778 1826.38 243.5 0 -90 2010 Partially cored DH241 417488.9 5469158 1844.08 117.7 0 -90 2010 Partially cored DH242 419599.4 5468424 1797.77 377.4 0 -90 2010 Partially cored DH243 419800.7 5468047 179.01 160.9 0 -90 2010 Partially cored DH244 420397.7 5468047 177.917 147.6 0 -90 2011 Partially cored DH244 416427.6 5467207 1842.68 239.3 0 -90 2011 Partially cored DH247 41752 546718 1819.92 255.8 0 -90 2011 Partially cored DH248 416036.7 546720 1855.83 189.5 0 -90 2011 Partially cored DH254 416347.2 5467514 1850.99 196.4 0 -9									
DH241 417488.9 5469158 1844.08 117.7 0 -90 2010 Partially cored DH242 41990.7 5468047 1791.01 160.9 0 -90 2010 Partially cored DH244 420397.7 5468047 1780.66 211 0 90 2010 Partially cored DH245 420217.5 5468413 1777.917 147.6 0 -90 2011 Partially cored DH246 416427.6 5467207 1842.68 239.3 0 -90 2011 Partially cored DH247 417152 5467188 1819.92 255.8 0 -90 2011 Partially cored DH249 416594.8 5467722 1848.472 186.4 0 -90 2011 Partially cored DH250 416347.2 5467510 1829.202 141.5 0 -90 2011 Partially cored DH251 416982.4 5467510 1829.202 141.5 0									
DH242 419599.4 5468424 1797.77 377.4 0 -90 2010 Partially cored DH243 419800.7 5468047 1791.01 160.9 0 -90 2010 Partially cored DH244 42037.7 5468047 1780.66 271 0 -90 2010 Partially cored DH246 416427.5 5468113 1777.917 147.6 0 -90 2011 Partially cored DH246 416427.6 5467207 1842.68 239.3 0 -90 2011 Partially cored DH248 416036.7 5467209 1855.83 189.5 0 -90 2011 Non-core DH250 416347.2 5467510 182.9202 141.5 0 -90 2011 Non-core DH253 41771.5 5467812 185.91 129 -90 2011 Non-core DH254 41682.2 546781 185.91 129 -90 2011 Non-core </td <td></td> <td></td> <td></td> <td></td> <td></td> <td></td> <td></td> <td></td> <td>-</td>									-
DH243 419800.7 5468047 1791.01 160.9 0 -90 2010 Partially cored DH244 420397.7 5468047 1780.66 271 0 -90 2010 Partially cored DH245 420217.5 546813 1777.917 147.6 0 -90 2011 Partially cored DH246 416427.6 5467207 1842.68 239.3 0 -90 2011 Partially cored DH247 417152 5467188 1819.92 255.8 0 -90 2011 Partially cored DH248 416036.7 5467209 1855.83 189.5 0 -90 2011 Partially cored DH254 416347.2 546710 1829.202 141.5 0 -90 2011 Non-core DH254 416428.2 5467492 1815.265 266.5 0 -90 2011 Non-core DH254 417614.5 5467841 1888.911 129 0 -90									
DH244 420397.7 5468047 1780.66 271 0 -90 2010 Partially cored DH245 420217.5 5468413 1777.917 147.6 0 -90 2010 Partially cored DH246 416427.6 5467207 1842.68 239.3 0 -90 2011 Partially cored DH247 417152 5467188 1819.92 255.8 0 -90 2011 Partially cored DH248 416036.7 5467209 1855.83 189.5 0 -90 2011 Non-core DH249 416582.4 5467701 1829.202 141.5 0 -90 2011 Partially cored DH251 416982.4 546710 1829.202 141.5 0 -90 2011 Partially cored DH254 416721.3 5467492 1815.265 266.5 0 -90 2011 Non-core DH254 416428.5 5467491 1858.911 129 0 -90									
DH245 420217.5 5468413 1777.917 147.6 0 -90 2010 Partially cored DH246 416427.6 5467207 1842.68 239.3 0 -90 2011 Partially cored DH247 417152 5467188 1819.92 255.8 0 -90 2011 Partially cored DH248 416036.7 5467202 1848.472 188.4 0 -90 2011 Partially cored DH249 416594.8 5467722 1848.472 188.4 0 -90 2011 Partially cored DH250 416347.2 5467510 1829.202 141.5 0 -90 2011 Partially cored DH254 417521.3 5467818 1829.202 141.5 0 -90 2011 Partially cored DH254 417752.3 546782 185.265 266.5 0 -90 2011 Non-core DH254 416742.5 5467841 1858.911 129 0									-
DH246 416427.6 5467207 1842.68 239.3 0 -90 2011 Partially cored DH247 417152 5467188 1819.92 255.8 0 -90 2011 Partially cored DH248 416036.7 5467209 1855.83 189.5 0 -90 2011 Non-core DH249 416594.8 5467722 1848.472 186.4 0 -90 2011 Partially cored DH250 416347.2 5467510 1829.202 141.5 0 -90 2011 Partially cored DH251 416982.4 5467510 1829.202 141.5 0 -90 2011 Partially cored DH254 416721.3 5467818 1821.717 287.7 0 -90 2011 Non-core DH254 417425.5 546742 1858.911 129 0 -90 2011 Non-core DH254 41628.2 5467841 1885.811 129 0 -90									
DH247 417152 5467188 1819.92 255.8 0 -90 2011 Partially cored DH248 416036.7 5467209 1855.83 189.5 0 -90 2011 Non-core DH249 416594.8 5467722 1848.472 186.4 0 -90 2011 Partially cored DH250 416347.2 5467514 1854.09 196.4 0 -90 2011 Partially cored DH251 416982.4 5467510 1829.202 141.5 0 -90 2011 Partially cored DH252 417521.3 5467841 1858.911 129 0 -90 2011 Partially cored DH254 416428.2 5467851 1858.911 129 0 -90 2011 Non-core DH255 417142.5 5467841 1828.148 78 0 -90 2011 Non-core DH256 419840.3 546799 1858.29 168 0 -90 2									
DH248 416036.7 5467209 1855.83 189.5 0 -90 2011 Non-core DH249 416594.8 5467722 1848.472 186.4 0 -90 2011 Partially cored DH250 416347.2 5467514 1854.09 196.4 0 -90 2011 Partially cored DH251 416982.4 5467510 1829.202 141.5 0 -90 2011 Non-core DH252 417521.3 5467818 1821.717 287.7 0 -90 2011 Partially cored DH254 416428.2 5467851 1858.911 129 0 -90 2011 Non-core DH254 41642.5 5467851 1858.911 129 0 -90 2011 Non-core DH256 41714.2.5 5467542 1775.353 135.5 0 -90 2011 Non-core DH257 42077.2 5467542 1775.353 135.5 0 -90 2011 </td <td></td> <td></td> <td></td> <td></td> <td></td> <td></td> <td></td> <td></td> <td></td>									
DH249416594.854677221848.472186.40-902011Partially coredDH250416347.254675141854.09196.40-902011Partially coredDH251416982.454675101829.202141.50-902011Partially coredDH252417521.354678181821.717287.70-902011Partially coredDH253417715.554674921815.265266.50-902011Non-coreDH254416428.254678111828.148780-902011Non-coreDH255417142.554678411828.148780-902011Non-coreDH256419840.35468961794.441180-902011Non-coreDH257420777.254675421775.353135.50-902011Non-coreDH258415818.354671691858.291680-902011Non-coreDH25941622.454671131845.1211980-902011Non-coreDH261421749.954676461767.893282.50-902011Non-coreDH263421750.35468341875.148810-902011Non-coreDH264422719.154676971764.855466.10-902011Partially coredDH265421775.354673411883.79150 <td></td> <td></td> <td></td> <td></td> <td></td> <td></td> <td></td> <td></td> <td>-</td>									-
DH250416347.254675141854.09196.40-902011Partially coredDH251416982.454675101829.202141.50-902011Non-coreDH252417521.354678181821.717287.70-902011Partially coredDH253417715.554674921815.265266.50-902011Partially coredDH254416428.254678511858.9111290-902011Non-coreDH255417142.554678411828.148780-902011Non-coreDH256419840.354689961794.441180-902011Non-coreDH25742077.254675421775.353135.50-902011Non-coreDH25841581.354671991858.291680-902011Non-coreDH254416223.454671131845.1211980-902011Non-coreDH25441689954663201826.278360-902011Non-coreDH264421749.954676461767.893282.50-902011Non-coreDH26342175.35467971764.855466.10-902011Non-coreDH264422719.154676971764.855466.10-902011Partially coredDH265421775.554705121819.166419.20									
DH251416982.454675101829.202141.50-902011Non-coreDH252417521.354678181821.717287.70-902011Partially coredDH253417715.554674921815.265266.50-902011Partially coredDH254416428.254678511858.9111290-902011Non-coreDH255417142.554678411828.148780-902011Non-coreDH256419840.354689661794.441180-902011Non-coreDH257420777.254675421775.353135.50-902011Non-coreDH258415818.354671691858.291680-902011Non-coreDH259416223.454671131845.1211980-902011Non-coreDH26041669954663201826.278360-902011Non-coreDH261421749.954676461767.893282.50-902011Non-coreDH26241573.654683431875.148810-902011Non-coreDH26342175.354676971764.855466.10-902011Non-coreDH264422719.154676971764.855466.10-902011Partially coredDH265421772.554705121819.136419.20 <t< td=""><td></td><td></td><td></td><td></td><td></td><td></td><td></td><td></td><td></td></t<>									
DH252417521.354678181821.717287.70-902011Partially coredDH253417715.554674921815.265266.50-902011Partially coredDH254416428.254678511858.9111290-902011Non-coreDH255417142.554678411828.148780-902011Non-coreDH256419840.354689961794.441180-902011Non-coreDH257420777.254675421775.353135.50-902011Non-coreDH258415818.354671691858.291680-902011Non-coreDH25941623.454671131845.1211980-902011Non-coreDH2604169954663201826.278360-902011Non-coreDH261421749.954676461767.893282.50-902011Partially coredDH263421753.654683431875.148810-902011Partially coredDH264422719.154676971764.855466.10-902011Partially coredDH264422719.154670311840.4611140-902011Partially coredDH265421772.554705121819.136419.20-902011Partially coredDH264422719.15467934183.79 <t< td=""><td></td><td></td><td></td><td></td><td></td><td></td><td></td><td></td><td>-</td></t<>									-
DH253417715.554674921815.265266.50-902011Partially coredDH254416428.254678511858.9111290-902011Non-coreDH255417142.554678411828.148780-902011Non-coreDH256419840.354689961794.441180-902011Non-coreDH257420777.254675421775.353135.50-902011Non-coreDH258415818.354671691858.291680-902011Non-coreDH25941623.454671131845.1211980-902011Non-coreDH26041669954663201826.278360-902011Non-coreDH261421749.954676461767.893282.50-902011Non-coreDH263421750.354683941765.699276.50-902011Non-coreDH264422719.154676971764.855466.10-902011Partially coredDH265421772.554705121819.136419.20-902011Non-coreDH264422719.154673411822.76143.50-902011Non-coreDH26441634.854670331840.4611140-902011Non-coreDH26441634.854673541822.76143.50-90 <td></td> <td></td> <td></td> <td></td> <td></td> <td></td> <td></td> <td></td> <td></td>									
DH254416428.254678511858.9111290-902011Non-coreDH255417142.554678411828.148780-902011Non-coreDH256419840.354689961794.441180-902011Non-coreDH257420777.254675421775.353135.50-902011Non-coreDH258415818.354671691858.291680-902011Non-coreDH259416223.454671131845.1211980-902011Non-coreDH26041669954663201826.278360-902011Non-coreDH261421749.954676461767.893282.50-902011Non-coreDH263415753.654685431875.148810-902011Non-coreDH264422719.154676971764.855466.10-902011Partially coredDH265421772.554705121819.136419.20-902011Partially coredDH264422719.154670931830.791500-902011Non-coreDH26441634.854673541822.76143.50-902011Partially coredDH26441708.854673541822.76143.50-902011Partially coredDH26441634.854673541822.76143.50 <t< td=""><td></td><td></td><td></td><td></td><td></td><td></td><td></td><td></td><td>-</td></t<>									-
DH255417142.554678411828.148780-902011Non-coreDH256419840.354689961794.441180-902011Non-coreDH257420777.254675421775.353135.50-902011Non-coreDH258415818.354671691858.291680-902011Non-coreDH259416223.454671131845.1211980-902011Non-coreDH26041669954663201826.278360-902011Non-coreDH261421749.954676461767.893282.50-902011Non-coreDH262415753.654685431875.148810-902011Non-coreDH263421750.35467971764.855466.10-902011Partially coredDH264422719.154676971764.855466.10-902011Partially coredDH265421772.554705121819.136419.20-902011Non-coreDH266416364.854670931840.4611140-902011Non-coreDH267416494.354673541822.76143.50-902011Partially coredDH268417086.854673541822.76143.50-902011Partially coredDH268417086.854673541822.76143.50 </td <td></td> <td></td> <td></td> <td></td> <td></td> <td></td> <td></td> <td></td> <td>-</td>									-
DH256419840.354689961794.441180-902011Non-coreDH257420777.254675421775.353135.50-902011Non-coreDH258415818.354671691858.291680-902011Non-coreDH259416223.454671131845.1211980-902011Non-coreDH26041669954663201826.278360-902011Non-coreDH261421749.954676461767.893282.50-902011Partially coredDH262415753.654685431875.148810-902011Non-coreDH263421750.354676971764.855466.10-902011Partially coredDH264422719.154676971764.855466.10-902011Partially coredDH265421772.554705121819.136419.20-902011Partially coredDH266416364.854670931840.4611140-902011Non-coreDH267416494.354670201833.791500-902011Partially coredDH268417086.854673541822.7621790-902011Partially coredDH269419593.654664401785.921140-902011Partially coredDH269419593.654664401785.92 <t< td=""><td></td><td></td><td></td><td></td><td></td><td></td><td></td><td></td><td></td></t<>									
DH257420777.254675421775.353135.50-902011Non-coreDH258415818.354671691858.291680-902011Non-coreDH259416223.454671131845.1211980-902011Non-coreDH26041669954663201826.278360-902011Non-coreDH261421749.954676461767.893282.50-902011Partially coredDH262415753.654685431875.148810-902011Non-coreDH263421750.35467971764.855466.10-902011Partially coredDH264422719.154676971764.855466.10-902011Partially coredDH265421772.554705121819.136419.20-902011Partially coredDH266416364.854670331840.4611140-902011Partially coredDH268417086.854673541822.76143.50-902011Partially coredDH268417086.854673541822.7621790-902011Partially coredDH269419593.654664401785.921140-902011Partially coredDH269419593.654673831830.99201.10-902011Partially coredDH269416884.75467383<									
DH258415818.354671691858.291680-902011Non-coreDH259416223.454671131845.1211980-902011Non-coreDH26041669954663201826.278360-902011Non-coreDH261421749.954676461767.893282.50-902011Partially coredDH262415753.654685431875.148810-902011Partially coredDH263421750.354689441765.699276.50-902011Partially coredDH264422719.154676971764.855466.10-902011Partially coredDH265421772.554705121819.136419.20-902011Partially coredDH264416364.854670931840.4611140-902011Non-coreDH265416364.854670931833.791500-902011Partially coredDH268417086.854673541822.76143.50-902011Partially coredDH268417086.854673541822.7621790-902011Partially coredDH269419593.65466401785.921140-902011Non-coreDH269416884.754673831830.99201.10-902011Partially cored									
DH259416223.454671131845.1211980-902011Non-coreDH26041669954663201826.278360-902011Non-coreDH261421749.954676461767.893282.50-902011Partially coredDH262415753.654685431875.148810-902011Non-coreDH263421750.354683941765.699276.50-902011Partially coredDH264422719.154676971764.855466.10-902011Partially coredDH265421772.554705121819.136419.20-902011Partially coredDH266416364.854670931840.4611140-902011Non-coreDH267416494.354670201833.791500-902011Partially coredDH268417086.854673541822.76143.50-902011Partially coredDH269419593.654673541822.7621790-902011Partially coredDH269419593.654664401785.921140-902011Non-coreDH270416884.754673831830.99201.10-902011Partially cored									
DH26041669954663201826.278360-902011Non-coreDH261421749.954676461767.893282.50-902011Partially coredDH262415753.654685431875.148810-902011Non-coreDH263421750.354683941765.699276.50-902011Partially coredDH264422719.154676971764.855466.10-902011Partially coredDH265421772.554705121819.136419.20-902011Partially coredDH266416364.854670931840.4611140-902011Non-coreDH267416494.354670201833.791500-902011Partially coredDH268417086.854673541822.7621790-902011Partially coredDH269419593.654664401785.921140-902011Non-coreDH269416884.754673831830.99201.10-902011Partially cored									
DH261421749.954676461767.893282.50-902011Partially coredDH262415753.654685431875.148810-902011Non-coreDH263421750.354683941765.699276.50-902011Partially coredDH264422719.154676971764.855466.10-902011Partially coredDH265421772.554705121819.136419.20-902011Partially coredDH266416364.854670931840.4611140-902011Non-coreDH267416494.354670201833.791500-902011Partially coredDH268417086.854673541822.7621790-902011Partially coredDH269419593.654664401785.921140-902011Non-coreDH270416884.754673831830.99201.10-902011Partially cored									
DH262415753.654685431875.148810-902011Non-coreDH263421750.354683941765.699276.50-902011Partially coredDH264422719.154676971764.855466.10-902011Partially coredDH265421772.554705121819.136419.20-902011Partially coredDH266416364.854670931840.4611140-902011Non-coreDH267416494.354670201833.791500-902011Partially coredDH268417086.854673541822.76143.50-902011Partially coredDH269419593.654664401785.921140-902011Non-coreDH270416884.754673831830.99201.10-902011Partially cored									
DH263421750.354683941765.699276.50-902011Partially coredDH264422719.154676971764.855466.10-902011Partially coredDH265421772.554705121819.136419.20-902011Partially coredDH266416364.854670931840.4611140-902011Non-coreDH267416494.354670201833.791500-902011Partially coredDH268417086.854673541822.76143.50-902011Partially coredDH269419593.654664401785.921140-902011Non-coreDH270416884.754673831830.99201.10-902011Partially cored									-
DH264422719.154676971764.855466.10-902011Partially coredDH265421772.554705121819.136419.20-902011Partially coredDH266416364.854670931840.4611140-902011Non-coreDH267416494.354670201833.791500-902011Partially coredDH268417086.854673541822.76143.50-902011Partially coredDH268417086.854673541822.7621790-902011Partially coredDH269419593.654664401785.921140-902011Non-coreDH270416884.754673831830.99201.10-902011Partially cored		415753.6			-				
DH265421772.554705121819.136419.20-902011Partially coredDH266416364.854670931840.4611140-902011Non-coreDH267416494.354670201833.791500-902011Partially coredDH268417086.854673541822.76143.50-902011Partially coredDH269419593.654673541822.7621790-902011Partially coredDH269419593.654664401785.921140-902011Non-coreDH270416884.754673831830.99201.10-902011Partially cored						0			-
DH266416364.854670931840.4611140-902011Non-coreDH267416494.354670201833.791500-902011Partially coredDH268417086.854673541822.76143.50-902011Partially coredDH268A417086.854673541822.7621790-902011Partially coredDH269419593.654664401785.921140-902011Non-coreDH270416884.754673831830.99201.10-902011Partially cored		422719.1	5467697	1764.855		0	-90		Partially cored
DH267416494.354670201833.791500-902011Partially coredDH268417086.854673541822.76143.50-902011Partially coredDH268A417086.854673541822.7621790-902011Partially coredDH269419593.654664401785.921140-902011Non-coreDH270416884.754673831830.99201.10-902011Partially cored			5470512			0	-90		-
DH268417086.854673541822.76143.50-902011Partially coredDH268A417086.854673541822.7621790-902011Partially coredDH269419593.654664401785.921140-902011Non-coreDH270416884.754673831830.99201.10-902011Partially cored	DH266	416364.8	5467093		114	0	-90	2011	Non-core
DH268A 417086.8 5467354 1822.762 179 0 -90 2011 Partially cored DH269 419593.6 5466440 1785.92 114 0 -90 2011 Non-core DH270 416884.7 5467383 1830.99 201.1 0 -90 2011 Partially cored	DH267	416494.3	5467020	1833.79	150	0	-90	2011	Partially cored
DH269 419593.6 5466440 1785.92 114 0 -90 2011 Non-core DH270 416884.7 5467383 1830.99 201.1 0 -90 2011 Partially cored	DH268	417086.8	5467354	1822.76	143.5	0	-90	2011	Partially cored
DH270 416884.7 5467383 1830.99 201.1 0 -90 2011 Partially cored	DH268A	417086.8	5467354	1822.762	179	0	-90	2011	Partially cored
	DH269	419593.6	5466440	1785.92	114	0	-90	2011	Non-core
DH271 416585.6 5467178 1835.772 163.1 0 -90 2011 Partially cored	DH270	416884.7	5467383	1830.99	201.1	0	-90	2011	Partially cored
	DH271	416585.6	5467178	1835.772	163.1	0	-90	2011	Partially cored



DH272	420487	5472030	1853.52	256	0	-90	2011	Non-core
DH272	416776.6	5467276	1832.45	148.4	0	-90	2011	Partially cored
DH273	421631.2	5472993	1862.17	214.6	0	-90	2011	Partially cored
DH274	419289	5466468	1788.48	139.3	0	-90	2011	Partially cored
DH275	419289	5472080	1840.26	273.5	0	-90	2011	Partially cored
				147			2011	-
DH277	417498.1	5466198	1811.11		0	-90		Non-core
DH278	416381.2	5467100	1840.66	242.9	0	-90	2011	Partially cored
DH279	418867.3	5470418	1841.11	96	0	-90	2011	Non-core
DH280	421473.2	5472331	1863.58	208.8	0	-90	2011	Partially cored
DH281	422150	5472820	1849.341	202	0	-90	2011	Non-core
DH282	416994.6	5467524	1828.87	118.55	0	-90	2011	Partially cored
DH283	423200.9	5472735	1818.88	402.3	0	-90	2011	Partially cored
DH284	423196.7	5473609	1812.18	305.4	0	-90	2011	Partially cored
DH285	415899.3	5467358	1870.55	96	0	-90	2011	Non-core
DH286	416235.5	5467364	1856.13	174	0	-90	2011	Non-core
DH287	421222.1	5471772	1858.25	332	0	-90	2011	Partially cored
DH288	422051.3	5472159	1822.06	329.5	0	-90	2011	Partially cored
DH289	422058.5	5471899	1815.55	419.7	0	-90	2011	Partially cored
DH290	421733.1	5471682	1827.7	173	0	-90	2011	Non-core
DH291	422426.3	5472321	1817.533	348.3	0	-90	2011	Partially cored
DH292	420221.3	5468418	1777.925	250.2	0	-90	2011	Partially cored
DH293	419849.9	5468989	1794.118	284.2	0	-90	2011	Partially cored
DH294	419589.4	5469408	1807.86	24	0	-90	2011	Non-core
DH295	420442.1	5469676	1797.488	121	0	-90	2011	Non-core
DH296	421348.4	5469975	1798.254	131	0	-90	2011	Non-core
DH297	421769.4	5471195	1834.956	396	0	-90	2011	Partially cored
DH298	422962.7	5471985	1805.997	478.4	0	-90	2011	Partially cored
DH299					0	-90	2011	Partially cored
DH300	417330.6	5468018	1827.07	230.6	0	-90	2011	Partially cored
DH301	423352.5	5471278	1790.36	471.6	0	-90	2011	Partially cored
DH302	418167.9	5468158	1817.637	274.4	0	-90	2011	Partially cored
DH303	423081.5	5470671	1783.08	429.7	0	-90	2011	Partially cored
DH304	417682.4	5467356	1814.52	177.8	0	-90	2011	Partially cored
DH304A	417682.4	5467356	1814.517	363	0	-90	2011	Partially cored
DH305	418126.4	5467438	1809.817	147.2	0	-90	2011	Fully cored
DH306	417431.4	5467040	1812.111	83.7	0	-90	2011	Partially cored
DH307	419662.4	5467977	1794.51	109.4	0	-90	2011	Partially cored
DH308	417891.1	5467825	1816.1	358.5	0	-90	2011	Partially cored
DH308A	417898.3	5467830	1816	131	0	-90	2011	Non-core
DH309	418324.1	5467899	1814.238	320	0	-90	2011	Partially cored
DH310	420667.8	5470907	1843.04	327	0	-90	2011	Partially cored
DH311	419093.7	5468146	1815.01	296.9	0	-90	2011	Partially cored
DH312	419249.3	5467906	1801.708	114.6	0	-90	2011	Partially cored
DH313	418591.4	5468223	1814.516	349.2	0	-90	2011	Partially cored
DH313A					0	-90	2011	Partially cored
DH315	418897.1	5467709	1803.973	128	0	-90	2011	Partially cored
DH316	419515.3	5468234	1803.487	207.7	0	-90	2011	Partially cored
DH317	418938	5468429	1818.801	428	0	-90	2011	Partially cored
GT01	416671.2	5467336	1836.12	176.55	0	-65	2011	Fully cored
GT02	416908.6	5467189	1826.8	162.3	80	-65	2011	Fully cored
DH299A	416974.8	5467830	1832.35	204.5	0	-90	2012	Partially cored
DH302A	418167.8	5468157	1818.07	293	0	-90	2012	Partially cored
	2.50		,		-			



DH314	421156.9	5471256	1862.76	395.5	0	-90	2012	Partially cored
DH318	419292	5468618	1818.84	399.4	0	-90	2012	Partially cored
DH319	422366.7	5471654	1821.063	395.5	0	-90	2012	Partially cored
DH319A	422344.4	5471653	1820.974	456	0	-90	2012	Partially cored
DH320	424072.9	5473387	1860.388	420.8	0	-90	2012	Partially cored
DH321	420434.4	5471233	1850.783	308.5	0	-90	2012	Partially cored
DH322	420927.3	5471580	1871.095	371.5	0	-90	2012	Partially cored
DH323	417284	5467305	1818.84	264.5	0	-90	2012	Partially cored
DH324	421391.3	5470942	1837.472	338.5	0	-90	2012	Partially cored
DH325	418611.9	5468227	1814.323	249.2	0	-90	2012	Partially cored
DH326	418969.7	5467582	1801.761	251.3	0	-90	2012	Partially cored
DH327	420086	5468045	1787.59	107.8	0	-90	2012	Partially cored
DH328	422859.6	5472284	1827.622	445.5	0	-90	2012	Partially cored
DH329	422121	5470935	1815.092	338.2	0	-90	2012	Fully cored
DH330	417575.6	5467282	1814.212	327.7	0	-90	2012	Partially cored
DH331	417916.4	5468835	1831.571	251	0	-90	2012	Non-core
DH332	422652.5	5471343	1801.964	395.6	0	-90	2012	Partially cored
DH333	416217.4	5468163	1866.457	250.5	0	-90	2012	Partially cored
DH333 DH334	410217.4	5468695	1794.199	160	0	-90	2012	Non-core
DH335			1765.824	371.5	0	-90	2012	
DH335 DH336	421761.6 417338.2	5468405	1813.568	90.4	0	-90	2012	Partially cored
DH330 DH337		5467020		182.5	0	-90	2012	Partially cored
	422614.6	5472829	1820.102	222	0	-90 -90		Partially cored
DH338	421034.4	5467201	1774.772	69.1			2012	Non-core
DH339	417342.9	5467073	1814.082		0	-90	2012	Partially cored
DH340	417441.6	5467208	1814.339	325.1	0	-90	2012	Partially cored
DH341	421021.3	5467195	1774.959	70	0	-90	2012	Non-core
DH342	423333.3	5472355	1804.742	228.4	0	-90	2012	Partially cored
DH343	418073.5	5469190	1837.4	109.5	0	-90	2012	Partially cored
DH344	418931.5	5469166	1828.458	287.3	0	-90	2012	Partially cored
DH345	419266.7	5468956	1803.702	324	0	-90	2012	Partially cored
DH346	419698.2	5468686	1794.704	110	0	-90	2012	Non-core
DH347	419968	5468342	1783	120.5	0	-90	2012	Partially cored
DH347A	419963.9	5468344	1781.301	340.5	0	-90	2012	Partially cored
DH348	417863.8	5468895	1833	155.8	0	-90	2012	Partially cored
DH349	423835.5	5472719	1837.783	211	0	-90	2012	Non-core
DH350	418994.4	5468597	1826.051	369.3	0	-90	2012	Partially cored
DH351	416142.3	5468501	1860.768	91.2	0	-90	2012	Partially cored
DH352	423607.2	5473344	1843.562	228	0	-90	2012	Non-core
DH353	419358.4	5468341	1817.361	422.5	0	-90	2012	Partially cored
DH354	419466	5468025	1800.939	167.7	0	-90	2012	Partially cored
DH355	419608.7	5468816	1797.074	326.9	0	-90	2012	Partially cored
DH356	415332.9	5466721	1853.608	168.4	0	-90	2012	Partially cored
DH357	419928.7	5468655	1784.991	310	0	-90	2012	Partially cored
DH358	420175.1	5468112	1785.195	280	0	-90	2012	Partially cored
DH359	419331.2	5469300	1814.544	280	0	-90	2012	Partially cored
DH360	415726.8	5466367	1845.367	118.5	0	-90	2012	Non-core
DH361	416851.6	5468915	1868.303	152.6	0	-90	2012	Partially cored
DH362	415296.7	5466428	1855.146	103.1	0	-90	2012	Partially cored
DH363	414950.2	5466773	1862.94	84.5	0	-90	2012	Partially cored
DH364	416697.3	5466344	1825.62	120	0	-90	2012	Partially cored
DH365	418376.4	5466261	1798.51	163.8	0	-90	2012	Partially cored
DH366	418633.3	5466939	1799.04	78.4	0	-90	2012	Partially cored
					-			



DH367	417634.5	5466223	1809.22	141.3	0	-90	2012	Partially cored
DH368	417151.1	5466634	1818.76	120.2	0	-90	2012	Partially cored
DH369	420326.7	5469460	1798.52	181.4	0	-90	2012	Partially cored
DH370	420367.1	5469102	1784.86	206.8	0	-90	2012	Partially cored
DH371	420403.1	5468726	1777.39	234.2	0	-90	2012	Partially cored
DH372	419294.4	5469591	1822.578	218.95	0	-90	2012	Partially cored
DH373	420600.9	5470196	1807.27	220.3	0	-90	2012	Partially cored
DH374	419285.2	5469979	1828.587	145.4	0	-90	2012	Partially cored
DH375	419843.7	5469979	1812.408	31.8	0	-90	2012	Partially cored
DH375A	419845.7	5469979	1812.46	71.6	0	-90	2012	Partially cored
DH375B	419791.9	5469971	1813.75	115.4	0	-90	2012	Partially cored
DH376	419701.2	5469718	1812.763	173.1	0	-90	2012	Partially cored
DH377	418654.6	5469719	1869.06	186.1	0	-90	2012	Partially cored
GT03	419782.7	5469285	1800.263	325	60	-65	2012	Fully cored
GT04	419940.4	5468464	1782.483	371.8	356	-65	2012	Fully cored
GT05	419043.6	5469286	1828.071	325	351	-65	2012	Fully cored
GT08	417773	5467518	1814.87	410.3	158	-65	2012	Fully cored
WB01a	423070	5470670	1784.4	138.6	0	-90	2012	Non-core
XH209	416248	5466910	1838	126.4	0	-90	2012	Partially cored

– Ends –

This announcement was authorised for release to the ASX by the Company Secretary, Emily Austin.

For Enquiries:

Sam Bowles | Chief Executive Officer info@aspirelimited.com

Dannika Warburton | Investor & Media Relations: <u>ir@aspirelimited.com</u>

Phone:

+61 7 3303 0827 (Brisbane Office) +97 6 7011 6828 (Mongolia Office) +61 2 8072 1400 (Share Registry)

Follow Aspire Limited:

Email Alerts https://aspirelimited.com/contact/email-alerts/

LinkedIn

https://www.linkedin.com/company/aspire-limited/



About Aspire Limited

Aspire Limited (ASX: AKM) is developing premium coking coal deposits in an environmentally sensitive manner to support global sustainable development, deliver shared prosperity to local host communities and long term value and growth for our shareholders.

Aspire's assets include the Ovoot Coking Coal Project (100% owned) and Nuurstei Coking Coal Project (90% owned) – both assets are strategically located in Khuvsgul aimag (province) of north-western Mongolia which are proximal to end markets.

The Ovoot Coking Coal Project (Ovoot) is world-class in terms of scale, product quality and project economics. With all major approvals in place, Aspire is now on a pathway to production with the view to deliver a highly sought-after 'fat' coking coal, classified within the highest category of coking coals, to customers in China and other end markets where there is robust forecast demand.

Aspire's transformational projects make the company uniquely positioned to deliver value and build a sustainable future in Mongolia. Aspire is deeply committed to responsible and sustainable development, prioritising community well-being and environmental protection. Aspire's operations include the construction of a new public-use highway and the creation of significant employment opportunities.

The Company is led by a proven team with extensive Mongolian mining and logistics experience and benefits from strategic alliances with key stakeholders as well as substantial support from Mongolian investors.

For further information, please visit: aspirelimited.com

Forward-Looking Statements

This report may contain forward-looking information which is based on the assumptions, estimates, analysis, and opinions of management and engaged consultants made in light of experience and perception of trends, current conditions and expected developments, as well as other factors believed to be relevant and reasonable in the circumstances at the date that such statements are made, but which may prove to be incorrect.

Assumptions have been made by the Company regarding, among other things: the price of coking coal, the timely receipt of required governmental approvals, the accuracy of capital and operating cost estimates, the completion of a feasibility studies on its exploration and development activities, the ability of the Company to operate in a safe, efficient and effective manner and the ability of the Company to obtain financing as and when required and on reasonable terms. Readers are cautioned that the foregoing list is not exhaustive of all factors and assumptions which may have been used by the Company.

Disclaimer

Although management believes that the assumptions made and the expectations represented by such information are reasonable, there can be no assurance that the forward-looking information will prove to be accurate.

Forward-looking information involves known and unknown risks, uncertainties, and other factors which may cause the actual results, performance, or achievements of the Company to be materially different from any anticipated future results, performance or achievements expressed or implied by such forward-looking information. Such factors include, among others, the actual market price of coking coal, the actual results of current exploration, the actual results of future exploration, changes in project parameters as plans continue to be evaluated, as well as those factors disclosed in the Company's publicly filed documents. Readers should not place undue reliance on forward-looking information.

Non-IFRS and Other Financial Measures

This announcement contains certain financial measures and ratios relating to financial forecasts derived from production schedules prepared on basis the Coal Reserve estimate (such as operating costs, cash flow, NPV and other measures) that are not recognised under international Financial Reporting Standards ("IFRS"). Although the Company believes these measures provide useful information, they should not be considered in isolation or as a substitute for measures of performance or cashflow prepared in accordance with IFRS. As these measures are not based on IFRS, they do not have standardised definitions and the way the Company calculates these measures may not be comparable to similarly titled measures used by other companies. You should therefore not place undue reliance on these measures.