

8th May 2025

LARGE-SCALE PORPHYRY POTENTIAL CONFIRMED BY DRILLING AT LINDEROS COPPER PROJECT

Mineralisation footprint almost doubled and set to grow further

Key Highlights

- Linderos Copper Project Joint Venture & Earn-in Partner Hanrine have drilled 7 deep diamond holes as part of their Second Earn-in commitment¹, with results returned from the first 4 holes confirming the potential for a large-scale porphyry copper system.
- Drilling was designed to target extensions to porphyry copper mineralisation at the Copper Ridge prospect, with drilling testing depth and lateral extensions to Titan's previous drilling.
- Hanrine's drilling has defined porphyry mineralisation over a strike extent of 1km and down to 1 kilometre depth, almost doubling previous drill defined mineralisation, with a significant result returned of:
 - 735m @ 0.23% Cu Eq² from 385m, *including 131m @ 0.29% Cu Eq* from 385m & *including 51m @ 0.37% Cu Eq* from 622.8m in DHCR-02.
- Further diamond drilling is currently underway as part of Hanrine's phase 1 10,000m drilling campaign to define porphyry extensions, with mineralisation remaining open at depth and to the southeast, northwest and west of current drilling limits.
- Additional drill results are expected to be delivered in the coming months as Hanrine continues toward completion of Linderos Project JV Earn-in Milestone 2 and commencement of Milestone 3³ in early Q3 2025.

Titan's CEO Melanie Leighton commented:

"We are very pleased to share the first round of encouraging results from drilling completed by Hanrine at our Linderos JV Project. The results have confirmed our belief that the Copper Ridge porphyry system is of significant scale, with drilling testing porphyry mineralisation over 1km of strike and down to 1km depth, doubling the previous drill defined porphyry footprint, remaining open in all directions."

¹ JV & Earn-in Milestone 2- Completion of 10,000m of diamond drilling or expenditure of US\$8 million.

² Copper Equivalent (Cu Eq) values – Requirements under the JORC Code

Assumed commodity prices for the calculation of Copper Equivalent (Cu Eq) is Cu US\$4.00/lb, Au US\$2,700/oz, Mo US\$15/lb and Ag US\$35/oz

[•] Recoveries are assumed from similar deposits: Cu = 85%, Au = 65%, Ag = 65%, Mo = 80%

Cu Eq (%) was calculated using the following formula: ((Cu% x Cu price 1% per tonne x Cu recovery) + (Au(g/t) x Au price per g/t x Au recovery) + (Mo ppm x Mo price per g/t x Mo recovery) + Ag ppm x Ag price per g/t x Ag recovery)) / (Cu price 1% per tonne x Cu recovery). Cu Eq (%) = Cu (%) + 0.63984 x Au(g/t) + 0.00030 x Mo (ppm) + 0.00829 x Ag (ppm)

[•] TTM confirms that it is the Company's opinion that all the elements included in the metal equivalents calculation have a reasonable potential to be recovered and sold.

³ JV & Earn-in Milestone 3- Completion of 15,000m of diamond drilling or expenditure of US\$12 million



8th May 2025

"We are very happy to be partnered with Hanrine, who have proven their dedication to expediting their exploration drilling at Linderos, and their ability to deliver meaningful results. Together, we look forward to delivering further results, the completion of Earn-in Milestone 2 and the commencement of Milestone 3, as we work toward unveiling the true potential of the Linderos Copper Project."

Linderos Copper Project Drilling Update

Titan Minerals Limited (**Titan** or the **Company**) (**ASX:TTM**) is pleased to provide an update on the Company's Linderos Copper Project (**Linderos**), which is being operated by a subsidiary company of Hancock Prospecting Pty Ltd (**Hancock**), Hanrine Ecuadorian Exploration and Mining S.A. (**Hanrine**) under a Joint Venture & Earn-in Agreement (**JVA**)⁴.

Hanrine are fully funding and managing a 10,000m diamond drilling program as part of their second Project Joint Venture and Earn-in commitment (**Milestone 2**) to earn an additional 25% interest in the Linderos Copper Project, taking their total earned interest to 30%.

Drill Program Details and Signficant Results

Drilling commenced in November 2024, with the initial campaign designed to test lateral and depth extensions to the Copper Ridge porphyry system, where Titan's previous drilling had demonstrated porphyry copper mineralisation over an area of approximately 500m north-south by 750m east-west, down to 400m depth.

As at 31 March, Hanrine had completed seven diamond drillholes for a total of 7,105 metres, of which results have been returned for the first four holes. Hanrine's drilling has tested a much larger area, almost double that of Titan's previous drilling, testing a strike extent of 1 kilometre and down to a depth of 1 kilometre. Significant results returned from Hanrine's drilling include:

- 398m @ 0.24% Cu Eq from 420m, *including 178m @ 0.30% Cu Eq* from 453.5m in DHCR-01.
- 735m @ 0.23% Cu Eq from 385m, including 131m @ 0.29% Cu Eq from 385m & including 51m @ 0.37% Cu Eq from 622.8m in DHCR-02.
- 367m @ 0.24% Cu Eq from 246m in DHCR-04.

Please refer to Table 1 and 2 in the appendices which detail results from the first four drillholes and collar and orientation details for all drillholes completed by Hanrine as at 31 March 2025.

Geological Observations and Interpretation

Initial results suggest that the porphyry system is much larger than that previously defined by Titan's drilling, with the system remaining open laterally and at depth. It is apparent from these latest results and geological observations that the Copper Ridge porphyry system favours a northwest-southeast orientation, most likely utilising a pre-existing structural corridor/ area of weakness for its emplacement.

This new understanding of the porphyry system is encouraging as it highlights the potential for porphyry mineralisation extensions to the southeast where there has not been any drilling, and to the northwest under the Meseta epithermal gold prospect, where previous limited drilling has only tested down to a depth of 150 metres.

⁴ Refer to ASX release dated 18th September for full details on the Linderos Project JVA



8th May 2025

Drilling was designed to target porphyry copper +/- gold mineralisation associated with potassic alteration and higher density of porphyry veinlets. Drilling was predominantly oriented towards east-northeast (070), as determined by structural and geochemical analysis, with drilling designed to intersect both A and B vein sets and to be perpendicular to the interpreted northwest-southeast orientation of the porphyry intrusion.

Copper and gold show a strong correlation due to the mineralisation type related to a gold rich porphyry system, where the gold is hosted in disseminated chalcopyrite as well as in veinlets. Higher grade molybdenum values are observed to be outboard of the higher-grade copper-gold porphyry mineralisation, with high-grade molybdenum intercepts returned in several intra-late porphyry phases, with continuity in molybdenum observed in the core of the system and at depth.

Figures 1,2, 3 and 4 highlight the locations of drilling completed in plan view, cross section and long section, showing significant drill intercepts, interpreted porphyry mineralisation and open extensions to mineralisation.

Hanrine's latest drill results build upon previous drilling completed in 2023 by Titan which returned significant intercepts of:

- 308m @ 0.35% Cu Eq from 54m *including 76m @ 0.49% Cu Eq* from 132m in CRDD22-003.
- 558m @ 0.24% Cu Eq from surface to end of hole (ending in mineralisation),

including 72m @ 0.41% Cu Eq from 21m & including 51m @ 0.35% Cu Eq from 373m & including 22m @ 0.46% Cu Eq from 524m in CRDD22-006.



8th May 2025

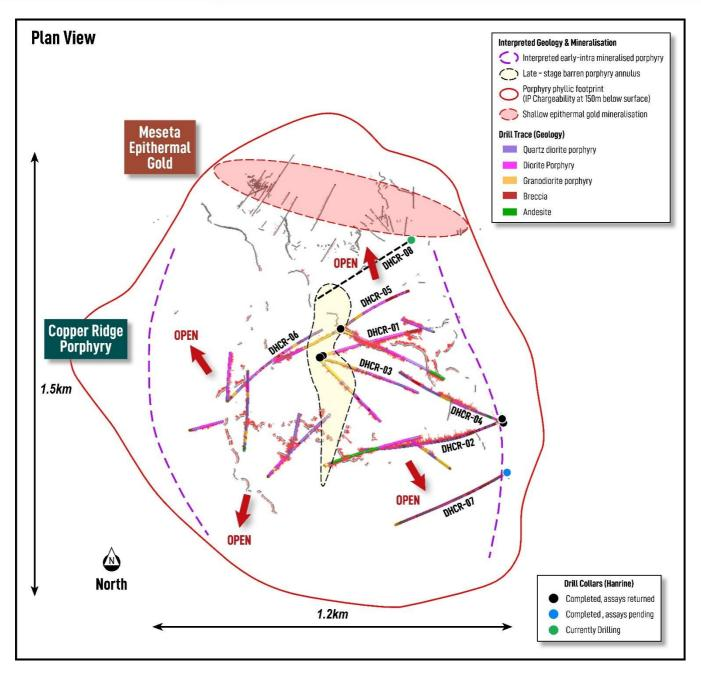


Figure 1. Plan view of the Copper Ridge prospect displaying Hanrine drill collars coloured by status, drill traces coloured by geology and assay histogram (Cu%). A simplified interpretation of the mineralised porphyry is included along with an interpreted late annulus (barren core) which is considered limited in volume when compared to the mineralised porphyry. The Meseta epithermal gold prospect is shown for context, where drilling has only been completed down to a maximum depth of 150m. Note that mineralisation appears to be following a northwest-southeast corridor, and as such remains open in these directions. Assay results are pending for hole DHCR05, DHCR-06, DHCR-07 and hole DHCR-08 is currently being drilled.

+61 8 6555 2950 info@titanminerals.com.au



8th May 2025

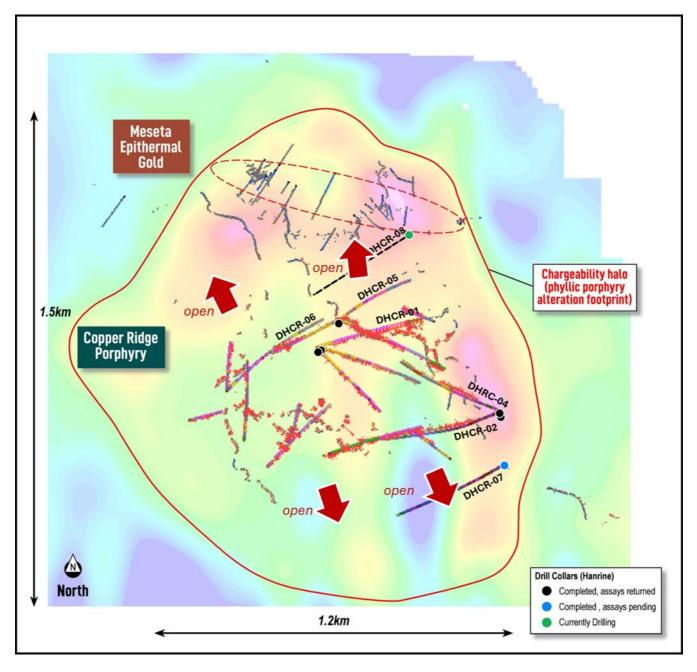


Figure 2. Plan view of the Copper Ridge prospect displaying Hanrine drill collars coloured by status, drill traces coloured by geology and assay histogram (Cu%). The base image shows IP chargeability depth slice approximately 150m below surface, with the chargeability high (red/yellow) areas mapping the phyllic porphyry alteration footprint ie. pyrite mineralisation. Note that the drilling and IP chargeability survey both show that mineralisation appears to be following a northwest-southeast corridor, with mineralisation remaining open to the northwest, southeast and to the west of the current limits of drilling.

+61 8 6555 2950 info@titanminerals.com.au



8th May 2025

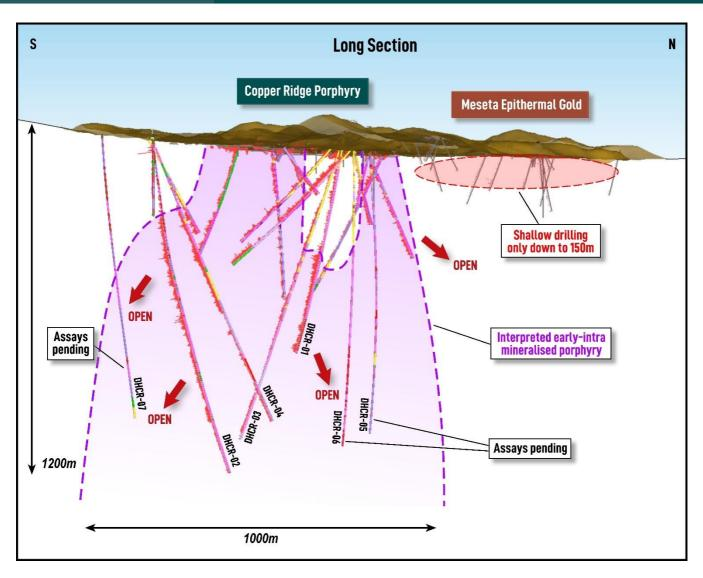


Figure 3. Copper Ridge long section looking west, displaying drill traces coloured by geology and assay histogram (Cu%), a simplified interpreted of the mineralised porphyry and late-stage porphyry core which is comparatively small in volume compared to the early-intra mineralised porphyry phases. It can be observed that mineralisation remains open at depth, to the north (under Meseta Gold prospect) and the south where there has been no previous drilling. Note that results are pending from holes DHCR-05, DHCR-06 and DHCR-07.



8th May 2025

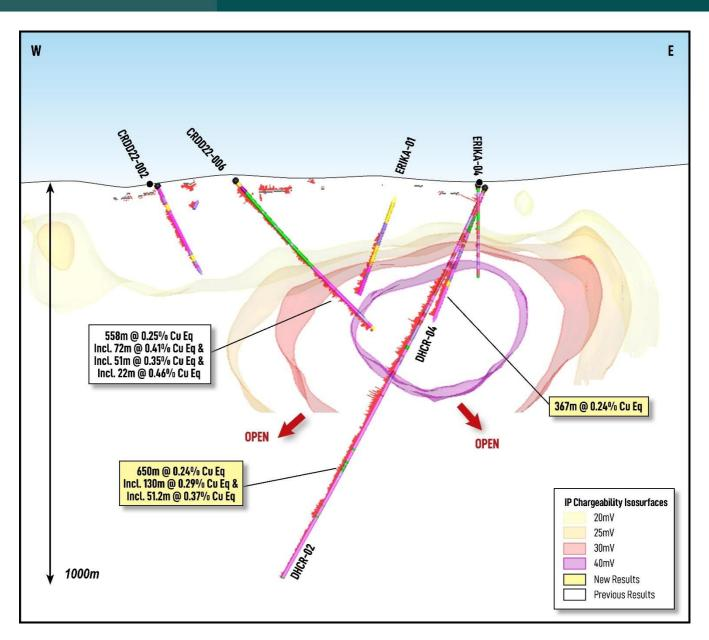


Figure 4. Copper Ridge cross section looking north, displaying drill traces coloured by geology and assay histogram (Cu%), significant drill intercepts and modelled 3D IP chargeability isosurfaces. Note that mineralisation remains open at depth and to the west and the east of current drill limits.

Next Steps

Drilling is currently underway to test the northwest and southeast extensions of Copper Ridge porphyry mineralisation, where to date there has been no drilling below 150m depth in the northwest (under Meseta Gold prospect), and no drilling has been completed to the southeast.

Drilling is also planned to test mineralisation that remains open to the west of Copper Ridge, where the mineralised porphyry phases in this area suggest a higher tenor of gold associated with copper.

In early Q3 2025, following completion of Earn-in Milestone 2, it is anticipated that Hanrine will commence Earn-in Milestone 3, which comprises 15,000m of diamond drilling. The next drilling campaign will continue



8th May 2025

to test extensions to porphyry mineralisation at the Copper Ridge prospect. Upon completion of Milestone 3, Hanrine will earn an additional 21%, taking their total interest in Linderos to 51%. A cash payment of US\$1 million is payable to Titan upon completion of Milestone 3.

The Company looks forward to providing further updates as drilling progresses and results are to hand.

ENDS-

Released with the authority of the Board.

Contact details:

Investor Relations: Australia

Melanie Leighton Chief Executive Officer E: melanie@titanminerals.com.au Ph: +61 8 6555 2950 Jane Morgan Investor & Media Relations E: jm@janemorganmanagement.com.au Ph: + 61 405 555 618

Follow us on:



www.linkedin.com/company/titan-minerals-ltd

www.twitter.com/MineralsTitan

www.titanminerals.com.au

For further information on the company and our projects, please visit www.titanminerals.com.au





8th May 2025

About the Linderos Project

The Linderos Project is located 20km southwest of the Company's flagship Dynasty Gold Project and is comprised of four contiguous concessions totalling an area of 143km2 located near the Peruvian border in southern Ecuador's Loja Province.

Located in a major flexure of the Andean Terrane, the Linderos Project is situated within a corridor of mineralisation extending from Peru through northern Ecuador that is associated with Palaeocene to late Miocene aged intrusions.

The majority of porphyry copper and epithermal gold deposits in southern Ecuador are associated with magmatism in this age range, with a number of these younger intrusions located along the margin of the extensive Cretaceous aged Tangula Batholith forming a favourable structural and metallogenic corridor for intrusion activity where Titan minerals holds a significant land position in southern Ecuador.



Figure 5. Titan Minerals southern Ecuador Projects, peer deposits and surrounding infrastructure

Copper Ridge Porphyry Prospect

The Copper Ridge Porphyry prospect (**Copper Ridge**) features surface copper-molybdenum anomalism highlighted by channel and soil sampling. Mineralisation is hosted within a diorite porphyry, with vein hosted and disseminated chalcopyrite-pyrrhotite-molybdenite, and secondary biotite plus green-grey sericite and pervasive quartz-alkali feldspar defining an early to transitional potassic alteration.

In 2022, Titan completed a maiden campaign of eight diamond drill holes for 3,702m at Copper Ridge to target porphyry mineralisation highlighted by surface mapping and geochemistry and limited shallow historical drilling. Titan's drilling was successful in intersecting wide intervals of porphyry copper-gold-



8th May 2025

molybdenum mineralisation from surface to approximately 400 metres vertical. Significant drill intercepts include:

CRDD22-003:

- 308m @ 0.4% Cu Eq from 54m, *including 76m @ 0.5% Cu Eq* from 132m &
- 91m @ 0.3% Cu Eq from 484m (mineralised to EOH).

CRDD22-006:

- 72m @ 0.4% Cu Eq from 21m, &
- 51m @ 0.4% Cu Eq from 373m, &
- 22m @ 0.5% Cu Eq from 524m

Within a broader intersection of 558m @ 0.2% Cu Eq from surface to end of hole.

Evidence that Copper Ridge has the potential to host higher-grade porphyry mineralisation is supported by intersections including 76m @ 0.5% Cu Eq from 132m in CRDD22-003 and 22m @ 0.5% Cu Eq from 524m in CRDD22-006.

Alteration types include potassic, phyllic, and intermediate argillic, with several complex phases of alteration overprinting evident. Potassic alteration (biotite-K-felspar-quartz±magnetite-pyrrhotite-chlorite), is pervasive affecting diorite porphyry and andesites. Phyllic alteration (quartz-sericite-pyrite) is seen to overprint the potassic alteration assemblage. Intermediate argillic alteration (chlorite-smectite-illite±carbonates), is pervasive and occurs as veins, overprinting former phyllic and potassic alteration.

Sulphide mineralisation includes chalcopyrite, pyrite, molybdenite, and pyrrhotite, both disseminated and within quartz veinlets. Disseminated chalcopyrite is observed to replace mafic minerals. Disseminated molybdenite is observed in groundmass and is also present in B-type quartz veinlets. Pyrrhotite is disseminated and is observed to replace mafic minerals in zones of potassic alteration. Magnetite is disseminated and observed to be overprinting mafic minerals.

Meseta Gold Prospect

To the immediate northeast of Copper Ridge Porphyry prospect, lies the Meseta Gold Prospect (**Meseta**). High-grade epithermal gold mineralisation was identified at the Meseta Gold prospect in 2017, when artisanal workings on a break-away slope were sampled. The slope exposes a stockwork of oxidised veinlets capped by transported boulders forming a plateau of perched alluvial sediments. The thin alluvial cap covers mineralisation and alteration in the area forming a geochemically blind target beneath only a few metres of transported material.

Gold mineralisation at Meseta is hosted in steep to sub-vertical structures at the margins of the outcropping porphyry stock and is associated with strong silicification and oxidation of sulphides. Alteration and mineralogical features indicate that Meseta is an intermediate sulphidation gold system.

In 2018, diamond drilling by Core Gold confirmed higher grade gold mineralisation in fresh rock. All drill holes intersected extensive hydrothermal related alteration and localised gold mineralisation. In late 2022, Titan completed a 14-hole diamond drill program with the following significant drill intercepts:

7.22m @ 13.77 g/t Au, 12.90g/t Ag from 66.3m within a broader intersection of 76.5m @ 1.41g/t Au.
 5.63 g/t Ag from surface in MGDD22-010.



8th May 2025

4.88m @ 12.87 g/t Au, 6.04 g/t Ag from 41.0m, *including a higher grade intercept of 1.64m @ 33.35 g/t Au, 11.28 g/t Ag* from 44.24m within a broader interval of 45.82m @ 1.40 g/t Au. 2.13 g/t Ag from 4.35m in MGDD22-012.

Meseta exhibits pervasive phyllic (quartz-paragonite±pyrite) alteration grading to intermediate argillic (paragonite-illite) alteration.

Mineralisation in veins occurs as massive pyrite, arsenopyrite, with minor galena and sphalerite. Vein thicknesses range from 30 to 80cm with an average of 60cm observed in drill core.

Wall rock mineralisation includes disseminated sulphides of varying concentrations of pyrite, arsenopyrite, sphalerite, pyrrhotite, and isolated intervals of galena, and chalcopyrite.

Meseta is the first of several epithermal gold targets defined by Titan's reconnaissance works within the Linderos Project to be drill tested, with high priority prospects proximal to porphyry copper-gold sources driving epithermal gold mineralisation.

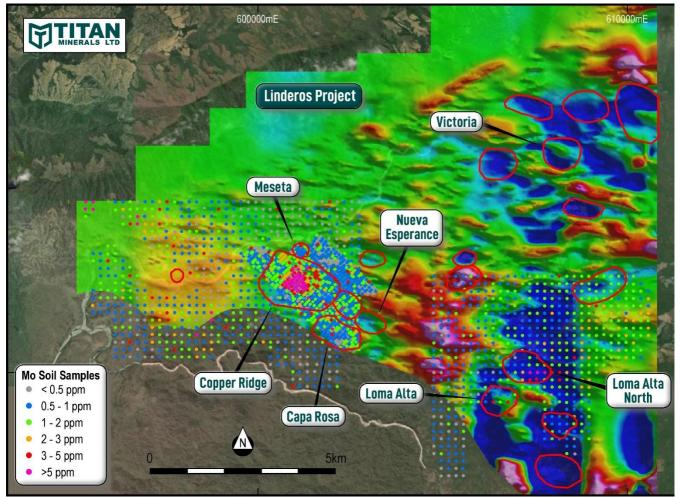


Figure 6. Overview of Linderos Copper Project displaying airborne magnetics (TMI RTP), regional soil geochemistry (molybdenum), with exploration targets outlined with red polygons



8th May 2025

Competent Person's Statements

The information in this report that relates to Exploration Results is based on and fairly represents information compiled by Ms Melanie Leighton, who is an experienced geologist and a Member of The Australian Institute of Geoscientists. Ms Leighton is a full-time employee at Titan Minerals and has sufficient experience which is relevant to the style of mineralisation and type of deposits under consideration and to the activity which she is undertaking to qualify as a Competent Person as defined in the JORC 2012 Edition of the 'Australasian Code for Reporting of Exploration Results, Mineral Resources, and Ore Reserves'. Ms Leighton consents to their inclusion in the report of the matters based on this information in the form and context in which it appears.

Forward-looking Statements

This announcement may contain "forward-looking statements" and "forward-looking information", including statements and forecasts. Often, but not always, forward-looking information can be identified by the use of words such as "plans", "expects", "is expected", "is expecting", "budget", 'outlook", "scheduled", "estimates", "forecasts", "intends", "anticipates", or "believes", or variations (including negative variations) of such words and phrases, or state that certain actions, events or results "may", "could", "would", "might", or "will" be taken, occur or be achieved. Such information is based on assumptions and judgments of Titan's directors and management regarding future events and results.

The purpose of forward-looking information is to provide the audience with information about Titan's expectations and plans. Readers are cautioned that forward-looking information involves known and unknown risks, uncertainties and other factors which may cause the actual results, performance or achievements of Titan and/or its subsidiaries to be materially different from any future results, performance or achievements expressed or implied by the forward-looking information. Forward-looking information and statements are based on the reasonable assumptions, estimates, analysis and opinions of Titan directors and management made in light of their experience and their perception of trends, current conditions and expected developments, as well as other factors that Titan directors and management believe to be relevant and reasonable in the circumstances at the date such statements are made, but which may prove to be incorrect. Titan believes that the assumptions and expectations reflected in such forward-looking statements and information are reasonable.

Readers are cautioned that the foregoing list is not exhaustive of all factors and assumptions which may have been used. Titan does not undertake to update any forward-looking information or statements, except in accordance with applicable securities law.



8th May 2025

Appendix A.

Table 1. Linderos Copper Project Significant Diamond Drilling Results

Hole ID		From	То	Interval	Cu	Au	Ag	Мо	Cu Eq ¹
		(m)	(m)	(m)	(%)	(g/t)	(ppm)	(ppm)	(%)
DHCR-01		134	258	124	0.13	0.03	0.45	60.04	0.17
DHCR-01		420	818.3	398.3	0.19	0.05	0.78	50.39	0.24
DHCR-01	including	453.5	631.5	178	0.23	0.06	0.90	64.04	0.30
DHCR-02		25.7	46	20.3	0.23	0.02	1.44	0.90	0.26
DHCR-02		277.4	927	649.6	0.19	0.05	0.97	34.34	0.24
DHCR-02	including	385	515.7	130.7	0.24	0.05	1.11	23.20	0.29
DHCR-02	& including	622.8	674	51.2	0.28	0.10	1.45	27.30	0.37
DHCR-02		953.52	1012.6	59.08	0.22	0.04	0.89	36.42	0.26
DHCR-03		931.63	958	26.37	0.11	0.01	0.54	26.85	0.13
DHCR-03		1022.3	1041.74	19.44	0.12	0.01	0.67	46.24	0.14
DHCR-04		245.7	612.9	367.2	0.21	0.03	0.87	19.29	0.24
DHCR-04	including	381	604	223	0.22	0.04	0.87	23.90	0.26
DHCR-04		673	684.83	11.83	0.24	0.05	0.89	44.84	0.29
DHCR-04		757	774.7	17.7	0.13	0.03	0.69	19.78	0.16
DHCR-04		878	896.4	18.4	0.13	0.04	1.39	35.85	0.18
DHCR-04		914.9	951	36.1	0.12	0.02	0.75	7.57	0.14
DHCR-04		977.7	996.75	19.05	0.10	0.01	0.43	8.38	0.11

Table 2. Linderos diamond drillhole collar and orientation details

Hole ID	Hole Type	Easting (m)	Northing (m)	RL (m)	Hole Depth (m)	Azimuth	Dip
DHCR-01	Diamond	601131	9527675	348.3	820.6	71.3	-65.0
DHCR-02	Diamond	601820	9527436	316	1200.7	248.2	-65.4
DHCR-03	Diamond	601131	9527675	348.3	1065.8	101.3	-70.4
DHCR-04	Diamond	601820	9527436	316	996.7	291.7	-65.6
DHCR-05	Diamond	601217.5	9527779	297.2	1004.1	48.9	-74.8
DHCR-06	Diamond	600791.5	9527510	281.7	1004.2	44.6	-64.1
DHCR-07	Diamond	601830	9527238	332	1013.4	239.5	-64.7

NB. All locations are given in WGS84 Datum.

¹ Copper Equivalent (Cu Eq) values – Requirements under the JORC Code

- Assumed commodity prices for the calculation of Copper Equivalent (Cu Eq) is Cu US\$4.00/lb, Au US\$2,700/oz, Mo US\$15/lb and Ag US\$35/oz
- Recoveries are assumed from similar deposits: Cu = 85%, Au = 65%, Ag = 65%, Mo = 80%
- Cu Eq (%) was calculated using the following formula: ((Cu% x Cu price 1% per tonne x Cu recovery) + (Au(g/t) x Au price per g/t x Au recovery) + (Mo ppm x Mo price per g/t x Mo recovery) + Ag ppm x Ag price per g/t x Ag recovery)) / (Cu price 1% per tonne x Cu recovery). Cu Eq (%) = Cu (%) + 0.63984 x Au(g/t) + 0.00030 x Mo (ppm) + 0.00829 x Ag (ppm)
- TTM confirms that it is the Company's opinion that all the elements included in the metal equivalents calculation have a reasonable potential to be recovered and sold.

6 May 2025

APPENDIX B

Linderos Project - 2012 JORC Table 1

Section 1 Sampling Techniques and Data

Criteria	JORC Code explanation	Commentary
Sampling techniques	 Nature and quality of sampling (e.g. cut channels, random chips, or specific specialised industry standard measurement tools appropriate to the minerals under investigation, such as down hole gamma sondes, or handheld XRF instruments, etc). These examples should not be taken as limiting the broad meaning of sampling. Include reference to measures taken to ensure sample representivity and the appropriate calibration of any measurement tools or systems used Aspects of the determination of mineralisation that are Material to the Public Report. In cases where 'industry standard' work has been done this would be relatively simple (eg 'reverse circulation drilling was used to obtain 1 m samples from which 3 kg was pulverised to produce a 30 g charge for fire assay'). In other cases more explanation may be required, such as where there is coarse gold that has inherent sampling problems. Unusual commodities or mineralisation types (eg submarine nodules may warrant disclosure of detailed information. 	 fire assay with a gravimetric finish. Samples returning >10ppm Au from the AA finish technique are re-analysed by 30g fire assay for Au with a gravimetric finish. An additional charge is split from sample for four acid digests with ICP-MS reporting a 48-element suite. Within the 48 elements suite, overlimit analyses of a 5-element suite are performed with an ore grade technique (ICP-AES) if any one element for Ag, Pb, Zn, Cu, Mo exceeds detection limits in the ICP-MS method.
Drilling techniques	 Drill type (e.g. core, reverse circulation, open-hole hammer, rotary air blast, auger, Bangka, sonic, etc) and details (e.g. core diameter, triple or standard tube, depth of diamond tails, face- sampling bit or other type, whether core is oriented and if so, by what method, etc). 	 Drilling HTW diameter core with standard tube core barrels retrieved by wire line, reducing to NTW diameter core as required at depth. Drill core is oriented by Reflex ACT III and True Core tools, Core is oriented with the Devicore device putting the orientation mark in the bottom of hole. Reliable oriented core is defined once at least two runs in a row have less than 10mm in rotation offset at HTW diameter and less than 8mm in NTW.
Drill sample recovery	 Method of recording and assessing core and chip sample recoveries and results assessed. Measures taken to maximise sample recovery and ensure representative nature of the samples. Whether a relationship exists between sample recovery and grade and whether sample bias may have occurred due to preferential loss/gain of fine/coarse material. 	 Diamond sample recovery is recorded on a run-by-run basis during drilling with measurements of recovered material measured against drill advance. Diamond core is split in weathered material, and in competent unweathered/fresh rock is cut by a diamond saw to maintain a representative sample for the length of the sample interval. No correlation between sample recovery and grade is observed.



6 May 2025



Criteria	JORC Code explanation	Commentary
Logging	 Whether core and chip samples have been geologically and geotechnically logged to a level of detail to support appropriate Mineral Resource estimation, mining studies and metallurgical studies. Whether logging is qualitative or quantitative in nature. Core (or costean, channel, etc.,) photography. The total length and percentage of the relevant intersections logged. 	 No data acquisition has commenced at the current stage of the project in support of mining or metallurgical studies. Diamond core samples are logged in detail, with descriptions and coded lithology for modelling purposes, with additional logging comprised of alteration, geotechnical, recovery, and structural logs including measurements based on core orientation marks generated from a Reflex ACTIII downhole survey tool. Logging is recorded for all sampled and mapped intervals with qualitative logging completed for lithological composition, texture, colour, structures, veining, alteration, and quantitative logging for observed mineralogy, and estimated mineral content of quartz sulphide minerals. All sampled intercepts in this report are logged for geology and alteration.
Sub-sampling techniques and sample preparation	 If core, whether cut or sawn and whether quarter, half or all core taken If non-core, whether riffled, tube sampled, rotary split, etc and whether sampled wet or dry. For all sample types, the nature, quality and appropriateness of the sample preparation technique. Quality control procedures adopted for all sub-sampling stages to maximise representivity of samples. Measures taken to ensure that the sampling is representative of the in situ material collected, including for instance results for field duplicate/second-half sampling. Whether sample sizes are appropriate to the grain size of the material being sampled. 	
Quality of assay data and laboratory tests	 The nature, quality and appropriateness of the assaying and laboratory procedures used and whether the technique is considered partial or total. For geophysical tools, spectrometers, handheld XRF instruments, etc, the parameters used in determining the analysis including instrument make and model, reading times, calibrations factors applied and their derivation, etc. Nature of quality control procedures adopted (eg standards, blanks, duplicates, external laboratory checks) and whether acceptable levels of accuracy (ie lack of bias) and precision have been established. 	 All reported results are submitted to an accredited independent laboratory and are analysed by methods considered 'near total' assay techniques as outlined in previous sections of this table. Sample preparation and analysis was completed by ALS Global laboratories. No geophysical tools used in reported channel sampling. Quality control and quality assurance procedures ("QAQC") are defined in Titan sampling procedure documents and for the reported results QAQC for reported channel sampling work is comprised of 4.8% blanks, 4% field duplicates, and 3.4% certified reference material (standards) for an aggregate 12% of QAQC independent of the laboratories in-house QAQC. All results are checked before upload to the digital database to confirm they are performing as expected.
Verification of sampling and assaying	 The verification of significant intersections by either independent or alternative company personnel. The use of twinned holes. Documentation of primary data, data entry procedures, data verification, data storage (physical and electronic) protocols. Discuss any adjustment to assay data. 	 Reported intersections are logged by professional geologists in Ecuador and data validated by a senior geologist in Australia. Twin holes have not been used in the reported exploration results. Original laboratory data files in CSV and locked PDF formats are stored together with the merged data. Field data is captured on both hard copy and digital formats, and transmitted to the database management team for validation and upload to a managed Access and MX deposits database controlled by the database manager. No adjustment to data is made in the reported results

6 May 2025



Criteria	JC	DRC Code explanation	Co	mmentary
Location of data points	•	Accuracy and quality of surveys used to locate drill holes (collar and down-hole surveys), trenches, mine workings and other locations used in Mineral Resource estimation. Specification of the grid system used Quality and adequacy of topographic control.	•	Drill collars are surveyed by handheld GPS. Surveys are accurate to +/- 5m in horizontal precision. All surveyed data is collected and stored in WGS84 datum Zone 17 south. Topographic control is based on LiDAR survey completed in August, 2022. The acquired data was from Copper Ridge and Meseta Gold prospects, covering an area of 12.8km ² . The minimum information density was 5 points per square metre, the flight altitude path was at 300m, with an average velocity of 70 knots. The overlap per flight pass was 42%, considering 16 flight lines.
Data spacing and distribution	•	Data spacing for reporting of Exploration Results. Whether the data spacing, and distribution is sufficient to establish the degree of geological and grade continuity appropriate for the Mineral Resource and Ore Reserve estimation procedure(s) and classifications applied. Whether sample compositing has been applied.	•	Early-stage exploration drilling has been conducted from available constructed drill platforms, with drilling designed to test targets defined by surface mapping, channel sampling and previous drilling. Drilling to date does not have adequate spacing or distribution sufficient to establish continuity of mineralisation or underpin a mineral resource estimation, and further systematic exploration and drilling is required to facilitate a Mineral Resource Estimate. Sample compositing has been applied in reported results, with average composite length being 2 metres.
Orientation of data in relation to geological structure	•	Whether the orientation of sampling achieves unbiased sampling of possible structures and the extent to which this is known, considering the deposit type. If the relationship between the drilling orientation and the orientation of key mineralised structures is considered to have introduced a sampling bias, this should be assessed and reported if material.		Geometry of the mineralisation identified in drilling has not been outlined with adequate sample density to comment on potential for bias in sampling. Relationship between drill orientation and orientation of key mineralised structures/ controls is not yet defined and requires further drilling to assess.
Sample security	•	The measures taken to ensure sample security.	•	Samples were collected by Hanrine geologists and held in a secured yard at Macara prior to being transported where laboratory and dispatch paperwork is processed. Samples are enclosed in polyweave sacks for delivery to the laboratory and weighed individually prior to shipment and upon arrival at the laboratory. Sample shipment is completed through a commercial transport company with closed stowage area for transport.
Audits or reviews	•	The results of any audits or reviews of sampling techniques and data.	•	No independent audit of project data or umpire laboratory checks have been undertaken by Titan for the reported results.

6 May 2025



Section 2 - Reporting of Exploration Results

Criteria	JORC Code explanation	Commentary
Mineral tenement and land tenure status	 Type, reference name/number, location and ownership including agreements or material issues with third parties such as joint ventures, partnerships, overriding royalties, native title interests, historical sites, wilderness or national park and environmental settings. The security of the tenure held at the time of reporting along with any known impediments to obtaining a license to operate in the area. 	 Titan Minerals Ltd, through its indirect wholly owned Ecuadorian subsidiaries holds a portfolio of exploration properties in the Loja and Zamora-Chinchipe Provinces of Ecuador. The Linderos project is comprised of four concessions in the Loja Province with Titan holding a 95% interest, while Hanrine owns a 5% interest in the Linderos E, Naranjo, Dynasty 1, and Chorrera, concessions totaling an area of 143km². Mineral concessions in Ecuador are subject to government royalty, the amount of which varies from 3% to 5% depending on scale of operations and for large scale operations (>1,000tpd underground or >3,000tpd open pit) is subject to negotiation of a mineral/mining agreement. Mineral concessions require the holder to (i) pay an annual conservation fee per hectare, (ii) provide an annual environmental update report for the concessions including details of the environmental protection works program to be adhered to for the following year submitted to the Environmental Department of the Ministry of Energy and Mines. These works do not need approval; and (iii) an annual report on the previous year's exploration and production activity. Mineral Concessions are renewable by the Ministry of Energy and Mines in accordance with the Mining Law on such terms and conditions as defined in the Mining Law.
Exploration done by other parties	• Acknowledgment and appraisal of exploration by other parties.	 The Company is not aware of any social, cultural, or environmental impediments to obtaining a license to operate in the area at the time of this report beyond the scope of regular permitting requirements as required under Ecuadorian Law. Linderos Project: 1974, The United Nations completes a 9-hole drilling program following a regional scale geochemical survey. 1978, the DGGM and Mission Espanola complete a 2-hole program totaling just over 400m drilled. 2004 until 2005 Dynasty Mining and Metals (later Core Gold Inc.) completed mapping, limited ground geophysical surveys and exploration sampling activity including 5 diamond drill holes totaling 1,146m drilled and 2,033 rock channel samples were taken from 1,161m of surface trenches 2007 to 2008, a Joint Venture arrangement with Mariana Resource Ltd ("Mariana") completed soil surveys and 8 diamond drill holes, of which six holes totaling 858m drilled are located within the Linderos Project's Chorrera concession. 2017-19, Core Gold Inc. (formerly Dynasty Metals and Mining Inc.) completed a series of 5m spaced trenches over a 100 x 150m area of artisanal mining operations to define a small zone of high-grade gold mineralisation and followed-up in 2018 with 11 diamond drill holes from 5 platforms testing the mineralisation at surface and ~1km east of outcropping surface mineralisation.

titanminerals.com.au ASX: TTM

6 May 2025



Criteria	JORC Code explanation	Commentary
Geology	• Deposit type, geological setting and style of mineralisation.	 Regionally, the Linderos project lies within the compressional Inter-Andean Graben that is bounded by regional scale faults. The graben is composed of multiple Miocene aged intrusions within thick Oligocene to Miocene aged volcano- sedimentary sequences overlying the Cretaceous aged Tangula Batholith that extends for over 80km from northern Peru into southern Ecuador. Local volcanic rocks cover the Chaucha, Amotape and Guamote terrains. This structural zone hosts several significant epithermal, porphyry, mesothermal, S-type granitoid, VHMS and ultramafic/ophiolite precious metal and base metal mineral deposits.
Drill hole Information	 A summary of all information material to the understanding o the exploration results including a tabulation of the following information for all Material drill holes: easting and northing of the drill hole collar elevation or RL (Reduced Level – elevation above sea level i metres) of the drill hole collar dip and azimuth of the hole down hole length and interception depth hole length. If the exclusion of this information is justified on the basis that the information is not Material and this exclusion does not detract from the understanding o the report, the Competent Person should clearly explain why this is the case. 	 No information has been excluded from this report. <i>n</i> <i>t</i> <i>f</i>
Data aggregation methods	 In reporting Exploration Results, weighting averaging techniques, maximum and/or minimum grade truncations (e.g., cutting of high grades) and cut-off grades are usually Material and should be stated. Where aggregate intercepts incorporate short lengths of high grade results and longer lengths of low grade results, the procedure used for such aggregation should be stated and some typical examples of such aggregations should be show in detail. The assumptions used for any reporting of metal equivalent values should be clearly stated. 	 Metal equivalent reporting is applicable to this announcement and the assumptions and inputs are detailed here:

6 May 2025



Criteria	JORC Code explanation	Commentary
Relationship between mineralisation widths and intercept lengths	 These relationships are particularly important in the reporting of Exploration Results. If the geometry of the mineralisation with respect to the drill hole angle is known, its nature should be reported. If it is not known and only the down hole lengths are reported, there should be a clear statement to this effect (e.g., 'down hole length, true width not known'). 	 All reported intersections are measured sample lengths and are not to be interpreted as true thickness. Exploration to date is not sufficient to define geometry or continuity of mineralisation reported. True widths to be estimated with completion of more advance exploration and commencement of both oriented core drilling and commencement of 3D visualisation and modelling work with project advancing to a scoping stage.
Diagrams	 Appropriate maps and sections (with scales) and tabulations of intercepts should be included for any significant discovery being reported These should include, but not be limited to a plan view of drill hole collar locations and appropriate sectional views. 	 Included in body of report as deemed appropriate by the competent person.
Balanced reporting	 Where comprehensive reporting of all Exploration Results is not practicable, representative reporting of both low and high grades and/or widths should be practiced to avoid misleading reporting of Exploration Results. 	 All material exploration results are included in this report, and location of all results are included in their entirety in the figures provided.
Other substantive exploration data	 Other exploration data, if meaningful and material, should be reported including (but not limited to): geological observations; geophysical survey results; geochemical survey results; bulk samples – size and method of treatment; metallurgical test results; bulk density, groundwater, geotechnical and rock characteristics; potential deleterious or contaminating substances. 	 No metallurgical test results, bulk density, or groundwater tests have been completed on areas related to the exploration results.
Further work	 The nature and scale of planned further work (e.g., tests for lateral extensions or depth extensions or large-scale step-out drilling). Diagrams clearly highlighting the areas of possible extensions, including the main geological interpretations and future drilling areas, provided this information is not commercially sensitive. 	 Included in body of report. Included in body of report as deemed appropriate by the competent person.

titanminerals.com.au ASX: TTM